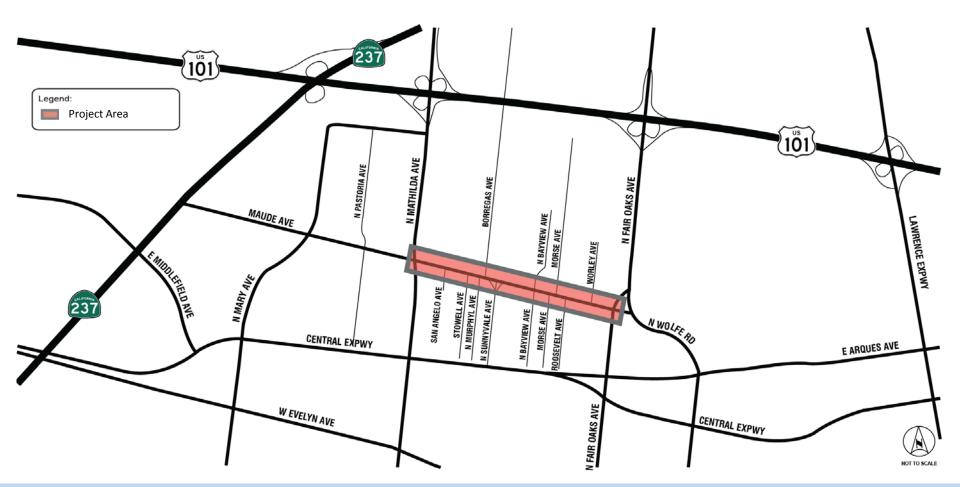






Project Location







Background

- 2014: The City of Sunnyvale conducted a corridor study along Maude Avenue between Mathilda Avenue and North Fair Oaks Avenue to determine feasible alternatives to implement bicycle lanes on the project corridor.
- The City's transportation plan and the 2006 Sunnyvale Bicycle Plan identifies the addition of bicycle lanes on Maude Avenue.
- In addition to the bicycle lanes, the proposed project includes pedestrian improvements (ADA-compliant curb ramps, enhanced crosswalks, removal of free-right turns, etc.). New landscaping is also included at the Maude Avenue & Sunnyvale Avenue intersection where the existing free-right lanes and porkchop islands are to be removed.
- 2015: The City presented the alternatives developed during the Maude Avenue Roadway Allocation Study to the community at two meetings, a public meeting at Bishop Elementary School and at a Bicycle and Pedestrian Advisory Commission (BPAC) meeting.
- May 17, 2016: Based on the recommendations of the City of Sunnyvale staff, the project was approved by the Sunnyvale City Council to proceed to the design and environmental stage.





Existing Corridor

- Approximately 1,320 vehicles/hour near Mathilda
 Avenue during PM peak
- Approximately 750 vehicles/hour near North Fair Oaks Avenue during PM peak
- Designated as bike route
- Provides access to Bishop Elementary School,
 Columbia Middle School (via Morse Avenue), King's
 Academy (east of Wolfe Road)
- VTA Bus Route 55 between Sunnyvale Avenue and North Fair Oaks Avenue





Project Purpose

- Improve bicycle and pedestrian safety
- Install ADA compliant ramps
- Improve bicycle and pedestrian circulation







Project Description

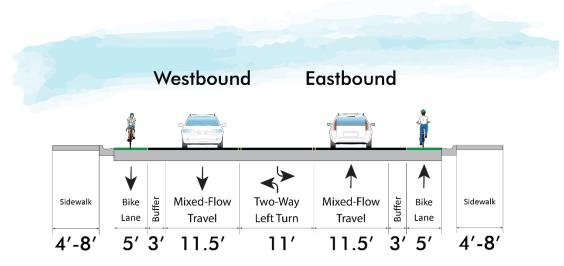
- No roadway widening or new signalization
- Corridor-wide restriping to maintain center-turn lane and provide buffered bicycle lanes by utilizing pavement that currently serves on-street parking
- Upgrade existing curb ramps to meet current ADA guidelines at 23 locations
- Eliminate channelized right-turn movements at Sunnyvale Avenue to improve pedestrian safety
- Modify the existing signal at the Sunnyvale Avenue intersection
- Remove and replace landscaping at the Sunnyvale Avenue intersection
- Relocate VTA bus stop from Maude Avenue to Sunnyvale Avenue to reduce midblock crossings
- Upgrade In-Roadway Warning Light system at Bayview Avenue
- Corridor-wide slurry seal pavement rehabilitation

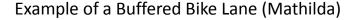




Proposed Maude Ave Cross Section

- Convert on-street parking to buffered bike lanes
 - Consistent with adopted Sunnyvale Bicycle Plan











Opening Year and No Build Conditions

- No LOS change between with and without project
- Build and no Build conditions the same

ш	Intersection	Intersection Control	AM Peak		PM Peak	
#			LOS	Delay	LOS	Delay
1	N. Mathilda Ave / Maude Ave	Signal	E	77.9	F	105.5
2	San Angelo Ave / Maude Ave	SSSC	С	22.8	С	24.8
3	Stowell Ave / Maude Ave	SSSC	С	17.4	С	23.8
4	N. Murphy Ave / Maude Ave	SSSC	С	21.9	С	24.5
5	Borregas Ave / Maude Ave	Signal	В	17.0	В	13.7
6	N. Sunnyvale Ave / Maude Ave	Signal	В	16.4	В	13.5
7	N. Bayview Ave / Maude Ave	SSSC	D	30.9	D	28.7
8	Morse Ave (South) / Maude Ave	SSSC	С	15.1	С	17.6
9	Morse Ave (North) / Maude Ave	SSSC	D	29.7	С	17.0
10	Roosevelt Ave / Maude Ave	SSSC	С	16.3	С	16.5
11	Worley Ave / Maude Ave	SSSC	В	13.5	В	14.5
12	N. Fair Oaks Ave / Maude Ave	Signal	С	34.0	D	39.2

AADT and Truck #/% (Opening Year)

	AADT	Truck %	Truck # (Daily)
Build	12,280	2.5%	307
No Build	12,280	2.5%	307

AADT and Truck #/% (Horizon Year)

	AADT	Truck %	Truck # (Daily)		
Build	17,818	2.5%	445		
No Build	17,818	2.5%	445		





Not a Project of Air Quality Concern

- Project will encourage bicycle ridership
- Project will improve safety of bicycles and pedestrians
- Project will not increase traffic volumes or truck traffic
- Project will not increase roadway capacity
- There is no change to the current or future LOS along the corridor





SR 84 Expressway Widening and SR 84/I-680 Interchange Improvements Project



April 27, 2017

Presented by Lynn McIntyre AECOM

PROJECT DESCRIPTION

The project would:

- Conform SR 84 to expressway standards
 - Widen from two to four lanes
 - Consolidate existing access openings
 - Provide a new bikeway
- Extend the existing HOV/express lane on SB I-680 northward by a total of approx. 2 miles
- Modify the SR 84/I-680 interchange
 - Add an auxiliary lane on southbound I-680 and extend the existing northbound I-680 auxiliary lane
 - Improve interchange ramps
 - Add a new bike connection through the interchange



SR 84 Expressway Widening and SR 84/I-680 Interchange Improvements Project

PROJECT LOCATION











PROJECT LOCATION

The <u>purpose</u> of the project is to:

- Improve SR 84 as a regional connection between I-680 and I-580
- Improve traffic circulation between SR 84 and I-680 and around interchange
- Improve safety for motorists and cyclists on SR 84
- Complete the statutory designation of SR 84 as an expressway facility







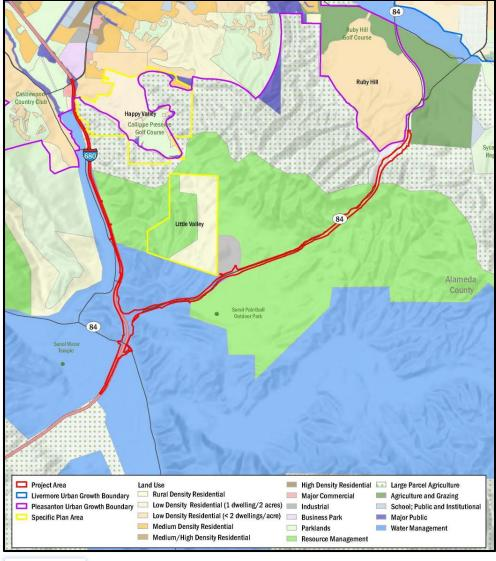


PROJECT LOCATION

The project is <u>needed</u> to address traffic congestion in the project area:

- SR 84 has congestion and reduced vehicle speeds for approximately 9 hours each weekday
- Bottleneck during PM peak period on northbound I-680 between the Calaveras Road/SR 84 on-ramp and northbound SR 84 off-ramp
- Local roadway congestion from motorists diverting from SR 84 and I-680

PROJECT LAND USE



Primary land uses:

- Agriculture (e.g., grazing and retail nursery)
- Resource and Water Management
- Manufacturing (GE-Hitachi Vallecitos Nuclear Center)
- Rural single-family residences (max 1 unit per 5 acres)











TRAFFIC DATA

Opening Year (2025) LOS Summary

Scenario	No. Intersections at LOS D, E, or F
No Build	5
Build	1

Note: LOS based on peak AM/PM period.

Horizon Year (2045) LOS Summary

Scenario	No. Intersections at LOS D, E, or F
No Build	8
Build	3

Note: LOS based on peak AM/PM period.



TRAFFIC DATA

Opening Year (2025) AADT Summary

	AADT				
Segment	No Build		Build		Truck
Segment	Total	Trucks (4%)	Total	Trucks (4%)	Volume Change
SR 84 mainline from east of I-680 to Vineyard Ave	43,959	1,758	52,206	2,089	331
Northbound I-680 to northbound SR 84 ramp	20,806	832	24,564	983	151
Southbound SR 84 to southbound I-680 ramp	19,898	796	23,575	943	147
I-680 mainline from after Andrade Rd to Calaveras Rd	191,349	7,654	191,349	7,654	0
I-680 mainline from Koopman Rd undercrossing to Sunol Blvd Interchange	158,459	6,339	151,835	6,073	-266







TRAFFIC DATA

Horizon Year (2045) AADT Summary

	AADT				
Segment	No Build		Build		Truck
Segment	Total	Trucks (4%)	Total	Trucks (4%)	Volume Change
SR 84 mainline from east of I-680 to Vineyard Ave	55,906	2,237	81,026	3,241	1,004
Northbound I-680 to northbound SR 84 ramp	26,266	1,051	37,911	1,516	465
Southbound SR 84 to southbound I-680 ramp	24,689	988	35,697	1,428	440
I-680 mainline from after Andrade Rd to Calaveras Rd	250,052	10,002	250,052	10,002	0
I-680 mainline from Koopman Rd undercrossing to Sunol Blvd Interchange	208,231	8,330	187,724	7,509	-821







PM2.5 ASSESSMENT

Not a Project of Air Quality Concern:

- Truck AADT would increase on SR 84, reflecting a route shift from I-680 and local streets, but truck percentage would be the same with and without the project (4%).
- No change in diesel truck capacity on I-680.
- The project would improve travel speeds and reduce PM_{2.5} emission rates compared to No Build.
- Intersections at LOS D, E, or F and delay times improve with the Build scenario in 2025 and 2045.

PM2.5 ASSESSMENT

Questions and Discussion



PM2.5 ASSESSMENT

For additional information, contact:

Lynn McIntyre

AECOM

510.874.3149

Lynn.mcintyre@aecom.com





