# **Priority Conservation Area Grant Program**





ASSOCIATION OF BAY AREA GOVERNMENTS METROPOLITAN TRANSPORTATION COMMISSION March 15, 2024

## What we will cover in this webinar

- 1) Context
- 2) Grant Program Overview
- 3) Eligibility Criteria
- 4) Selection Criteria
- 5) Next Steps





### **Context: Plan Bay Area 2050 and PCAs**

**Plan Bay Area** 2050



The long-range plan charts a course for the nine-county San Francisco Bay Area, focused on the *future of transportation, housing, the economy,* and the environment.

**Guiding Principle:** Healthy



**Plan Element:** Environment



**Key Themes** 



A <u>Healthy</u> Bay Area where the region's natural resources, open space, clean water and clean air are conserved and the region actively reduces its environmental footprint and protects residents from environmental impacts.

The first-ever **Environment Element** prioritizes the preservation and improvement of land, air and water in Bay Area communities through strategies that conserve current resources, mitigate the effects of climate change, adapt to hazardous climate events.

STRATEGY EN5

#### **Reduce Risks from Hazards**

**STRATEGY EN1** 

SEA LEVEL RISE

ADAPTATION

**Expand Access to Parks and Open Space** 

STRATEGY EN4

JRBAN GROWTH





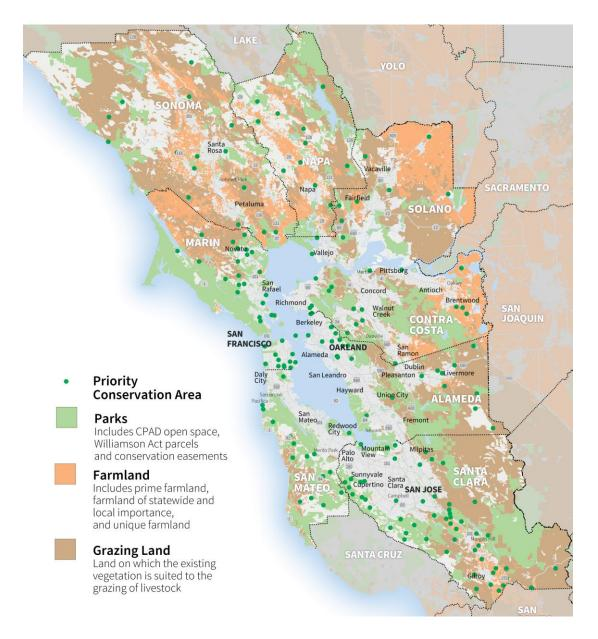


STRATEGY EN6

# **PCA Designations**

Currently, there are **185 designated PCAs**, representing approximately **2.3 million acres** 

- 2007 The PCA planning framework established a process for nominations for regionally designating areas of regional significance that have broad community support and an urgent need for protection.
- 2014 Minor framework update established four primary designation types: natural landscapes, agricultural lands, urban greening, and regional recreation
- 2024 PCA Refresh developing updates to the planning framework and designation process, particularly to advance the use of data and the integration of equity and resilience





### PCA Designations – Map Viewer

### Includes:

- PCA Points
- PCA Polygons
- PCA Name
- Nominating Agency
- Acreage
- Year Designated

Accordition of Bay Area Gavernments Metropolitan Transportation Draft Prio	rity Conservation Area Refresh Mapping Viewer
LAYERS         (Click the check box to turn each on and off)         >       Overlays         >       Existing Locally-Nominated PCAs         >       Eligible PCA Overview         >       Detailed PCA Type Data by Objective         >       Regionally-Identified PCAs	<ul> <li>Clearlake</li> <li>Walley</li> <li>Roseville</li> <li>Roseville</li> <li>Sacramento</li> <li>Sacramento</li> <li>Elk Grove</li> <li>Fairfield</li> </ul>
LEGEND Existing Locally-Nominated PCAs	Concord Stockton San Joaquin Valley San Frantisco
Existing PCA Points  • Existing PCA Polygons	San Mateo San Jose San Jose San Jose Santa Cruz Santa Cruz Santa Cruz Santa Cruz

https://mtc.ca.gov/planning/land-use/priority-conservation-areas-pcas



# PCA Grant Program

- Co-managed by MTC and the State Coastal Conservancy
- Eligible project types have included:
  - Protection of natural resource, open space, or agricultural lands and ag economy
  - Habitat restoration or enhancements
  - Bicycle and pedestrian access improvements
  - Urban greening
  - Planning activities
- Two separately managed programs:
  - North Bay (CTAs)
  - ➢ Rest of Bay (MTC/SCC)



Milagra Battery Trail Image Source: Vivien Kim Thorp, Golden Gate National Parks Conservancy



900 Innes Park Planning Image Source: San Francisco Recreation and Parks



Pinole Shores to Bayfront Park Image Source: Karin Betts



Dotson Family Marsh Image Source: East Bay Regional Parks District





### 1) Regional Call:

- Call for Projects will be for all nine counties
- MTC/ABAG and SCC evaluation committee will recommend projects for funding

### 2) Available Local Funds:

Ability to support broader suite of regional conservation priorities

### 3) Two Phases of Funding

- Current Support near-term need
- 2025 Incorporate PCA Refresh







Funding Round	Anticipated Funding*	Eligible Geographies	Focus
Phase 1 March 2024	<ul> <li>\$8.5 million total</li> </ul>	<ul> <li>Existing PCAs</li> </ul>	<ul> <li>Address near-term conservation funding needs</li> </ul>
<b>Phase 2</b> 2025	<ul> <li>\$8+ million total</li> </ul>	<ul> <li>New, updated, and existing PCAs</li> </ul>	<ul> <li>Incorporate PCA Refresh framework and priorities</li> <li>Support General Plan Open Space Element updates (SB1425)</li> </ul>

\* Minimum award: \$200k Maximum award: \$1M






#### Geographic Scope

- Nine County Bay Area
- Within designated PCAs\*

#### Eligible Applicants

- Local governments (cities, towns, counties)
- County transportation agencies
- Parks and open space districts
- Tribes
- Water/utility districts
- Land trusts
- Non-profits and Community-based organizations



\*Projects not entirely within an existing PCA may be considered on a case-by-case basis.

ASSOCIATION OF BAY AREA GOVERNMENTS METROPOLITAN TRANSPORTATION COMMISSIO



#### Eligible Activities


- Planning and design
- Project implementation
  - Engagement
  - Permitting & environmental review
  - Project materials, labor, & construction
- Acquisition and protection





# Eligible Project Types


- 1) Protection, Restoration or Enhancement of Natural Resources, Open Space, or Agricultural Lands
  - Acquisitions or easements
  - Restoration or enhancements
  - Support ag protection and economy
- 2) Pedestrian and bicycle facilities
- 3) Urban Greening
- 4) Visual Enhancements







- PCA Program Goals
  - Meet one or more
- Partnerships / EPC Benefits
- Regional Significance
  - Serve a greater-than-local need
- Likelihood of Success
  - Programmatic capacity
  - Leveraging resources
    - Match not required but considered





## Phase 1 Funding Targets

#### Purpose

 Invest a minimum of \$6M in projects that result in long-term protection, restoration and enhancement of habitats and agricultural lands

#### Location

- Minimum 1 per county
- 50% of funds to PCAs in Marin, Sonoma, Napa, and Solano counties
- Types
  - Mix of eligible activities







### Two Step Application Process

- 1) Submit a completed Letter of Interest Application Form
  - Due May 8
- 2) Upon evaluation, a limited number of applicants will be invited to submit more detailed proposals
  - Due August 28





### Phase 1 PCA Grant Schedule

#### Schedule and Deadlines

- May 8 Letters of Interest Application Forms Due
- June 6 Notices / Invitations for Full Applications Sent
- Week of June 24 Office Hours for Invited Applicants
- August 28 Full Proposals Due
- November MTC Commission Action
- December Desired project start date





- Please submit questions to:
  - pcagrants@bayareametro.gov
- Responses to FAQs will be posted to the MTC PCA Grants website:
  - https://mtc.ca.gov/funding/funding-opportunities/priorityconservation-area-pca-grants





#### **Ben Botkin**

#### **Priority Conservation Area Grants Manager**

pcagrants@bayareametro.gov

415.778.5299

