TRAFFIC ADVISORY

Good afternoon,

Work continues on the Richmond-San Rafael (RSR) Bridge Access Improvement Project. A video detailing the progress on the project can be viewed on the MTC website: https://mtc.ca.gov/our-work/plans-projects/major-regional-projects/richmond-san-rafael-bridge-access-improvements.

Construction updates for the week of July 30th are as follows:

DAYTIME

- Monday Friday 7AM-3:30PM Shoulder closures in the westbound direction of I-580 on the RSR Bridge.
- Tuesday-Friday 10AM-2PM Closure of the eastbound Main Street (San Quentin) On-Ramp to I-580. Please see detour map 1 (note this affects GGTD route 40 bus)

NIGHTTIME

- Monday(PM) Saturday(AM): 9PM-5AM in Marin Lane closures in the eastbound and westbound directions of I-580 from Sir Francis Drake Boulevard over the RSR Bridge. One lane in each direction will remain open at all times.
- Monday(PM) Saturday(AM): 9PM-5AM in Richmond Lane closures in the eastbound and westbound directions of I-580 between Castro Street and the RSR Bridge. One lane in each direction will remain open at all times.
- Monday(PM) Saturday(AM): 7PM-5AM in Marin Closure of the westbound I-580 Main Street (San Quentin) off-ramp. Please see Detour Map 2. Note that this affects the GGTD route 40 bus.
- Monday(PM) Saturday (AM): 10PM-5AM in Richmond Closure of the eastbound I-580 off-ramp to Richmond Parkway / East Standard Avenue. Please see Detour Map 3.
- Monday(PM) Saturday(AM): 7PM-5AM in Richmond Closure of the eastbound I-580 on-ramp from East Standard Avenue and Castro Street. Please see Detour Map 4.
- Monday (PM) Saturday(AM): 9PM-5AM in Richmond Closure of the westbound I-580 off-ramp to Stenmark Drive. Please see Detour Map 5
- Monday (PM) Saturday(AM): 9PM-5AM in Richmond Closure of the eastbound I-580 on-ramp from Stenmark Drive. Please see Detour Map 6. NOTE: THIS DETOUR WILL REQUIRE MOTORISTS TO CROSS THE RSR BRIDGE. TOLL WILL BE REIMBURSED TO MOTORISTS.

SPECIAL NOTICE: THE EASTBOUND PEAK PERIOD USE LANE ON THE RICHMOND SAN RAFAEL BRIDGE IS OPERATIONAL DAILY FROM 2PM TO 7PM.

SPECIAL NOTICE FOR GOLDEN GATE TRANSIT RIDERS: THE GOLDEN GATE TRANSIT DISTRICT BUS STOP LOCATED ON THE MAIN STREET ON-RAMP SERVING SAN QUENTIN VILLAGE (580 ON-RAMP AT MAIN) HAS BEEN TEMPORARILY RELOCATED TO FRANCISCO BOULEVARD. THIS STOP SERVICES ROUTE 40 AND 40X. PLEASE SEE DETOUR MAP 7 FOR THE LOCATION OF THE TEMPORARY BUS STOP. THIS

RELOCATION WILL BE TEMPORARY AFTER WHICH TIME THE STOP WILL BE MOVED BACK TO THE RECONSTRUCTED MAIN STREET ON-RAMP.

SPECIAL NOTICE FOR CYCLISTS: THE BIKE PATH SHUTTLE BETWEEN MARINE STREET AND STENMARK DRIVE IS AVAILABLE BETWEEN 7AM AND 7PM SEVEN DAYS PER WEEK. FOR SHUTTLE PICK UP, PLEASE CALL 510-715-1465 MONDAY THROUGH FRIDAY OR 510-715-0765 ON SATURDAY AND SUNDAY. PLEASE EXPECT A 20-MINUTE WAIT FOR SHUTTLE SERVICE. PLEASE SEE DETOUR MAP 8.

Notice: This information is based on the work plans submitted by the contractors which are subject to change. For the most current information on all lane and ramp closures, please check the web site shown below before beginning your travel.

For More Information

For more information or to see a video about the project, please visit: http://mtc.ca.gov/our-work/plans-projects/major-regional-projects/richmond-san-rafael-bridge-access-improvements. If you have additional questions about the project or construction updates, please call the project hotline at (510) 273-3640.

About the RSR Bridge Access Improvement Project

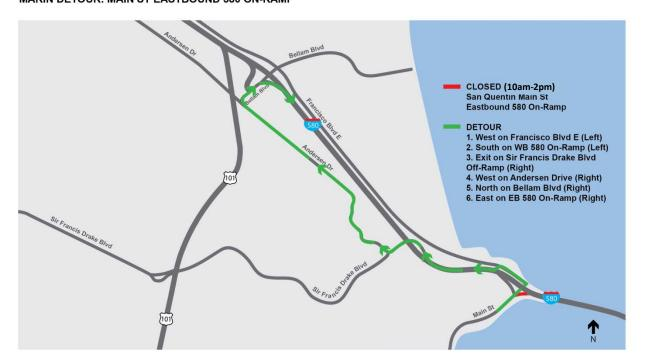
Over the last 50 years, the Richmond-San Rafael (RSR) Bridge has efficiently and effectively served Bay Area travelers while seeing a steady increase in daily vehicle use in recent years. From 2009 to 2014, the Annual Average Daily Traffic (AADT) across the bridge climbed from 70,000 to 80,000 representing a 14.3 percent increase. The RSR Bridge Access Improvements will ease congestion by increasing vehicle capacity on the Bridge and providing a new route for non-motorized travelers.

The RSR Bridge Access Improvement Project is made possible by a partnership between BATA, Caltrans, the Contra Costa County Transportation Authority (CCTA), and the Transportation Authority of Marin (TAM).

You are receiving this e-mail as a courtesy from the Richmond-San Rafael Bridge Access Improvement Project. We send out notifications when contractors on the project plan a lane closure or construction activity that may have an effect on traffic in the vicinity. If you no longer wish to receive these notifications, please respond to this e-mail and state that you would like to be removed from the distribution list.

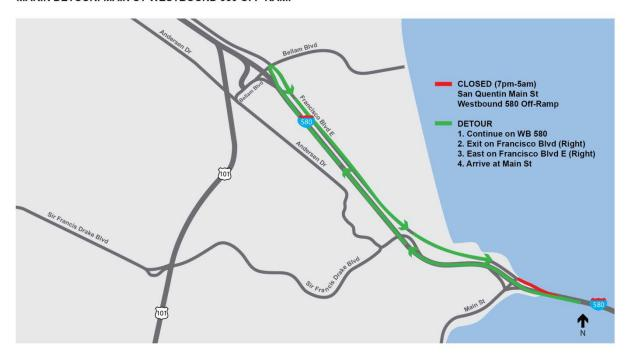
Detour Map 1

MARIN DETOUR: MAIN ST EASTBOUND 580 ON-RAMP



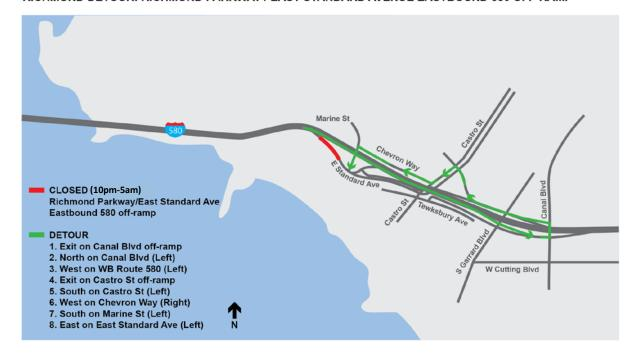
Detour Map 2

MARIN DETOUR: MAIN ST WESTBOUND 580 OFF-RAMP



Detour Map 3

RICHMOND DETOUR: RICHMOND PARKWAY / EAST STANDARD AVENUE EASTBOUND 580 OFF-RAMP

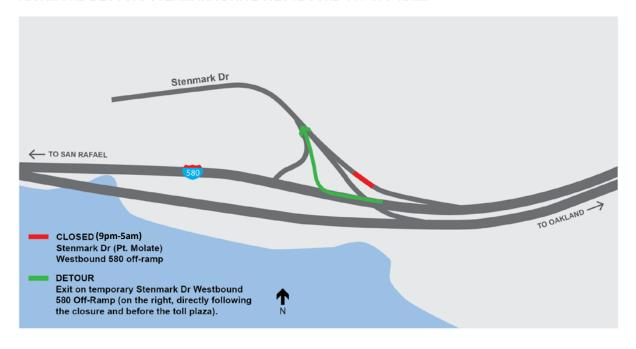


Detour Map 4

RICHMOND DETOUR: EAST STANDARD AVE AND CASTRO ST EASTBOUND 580 ON-RAMPS

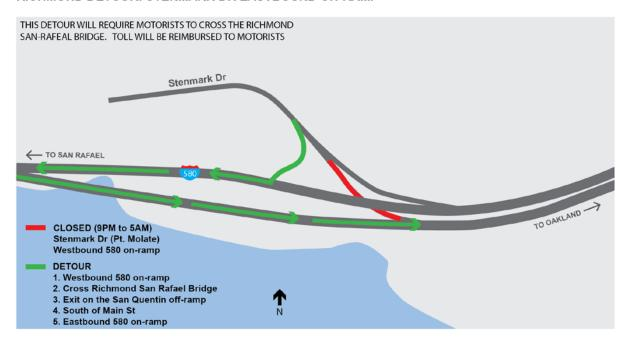


RICHMOND DETOUR: STENMARK DRIVE WESTBOUND 580 OFF-RAMP



Detour Map 6

RICHMOND DETOUR: STENMARK DR EASTBOUND ON-RAMP



Detour Map 8

MARIN: 40/40X BUS STOP RELOCATION



RICHMOND DETOUR: BICYCLE PATH CLOSURE AND SHUTTLE PICK-UP LOCATIONS

