
APPENDIX A - 60

Project Delivery

Annual Listing of Federally Obligated Projects for Federal Fiscal Year 2015

2017 TIP













ANNUAL LISTING OF FEDERALLY OBLIGATED PROJECTS


Federal Fiscal Year 2014-2015

(October 1, 2014 through September 30, 2015)





Metropolitan Transportation Commission





METROPOLITAN
TRANSPORTATION
COMMISSION

Joseph P. Bort MetroCenter 101 Eighth Street Oakland, CA 94607-4700 TEL 510.817.5700 TTY/TDD 510.817.5769 FAX 510.817.5848 EMAIL info@mtc.ca.gov WEB www.mtc.ca.gov

Dave Cortese, Chair Santa Clara County

Jake Mackenzie, Vice Chair Sonoma County and Cities

Alicia C. Aguirre
Cities of San Mateo County

Tom Azumbrado U.S. Department of Housing and Urban Development

Jason Baker Cities of Santa Clara County

Tom Bates Cities of Alameda County

David Campos City and County of San Francisco

Dorene M. Giacopini U.S. Department of Transportation

> Federal D. Glover Contra Costa County

> > Scott Haggerty Alameda County

Anne W. Halsted San Francisco Bay Conservation and Development Commission

> Steve Kinsey Marin County and Cities

Sam Liccardo San Jose Mayor's Appointee

> Mark Luce Napa County and Cities

Julie Pierce Association of Bay Area Governments

> Bijan Sartipi California State Transportation Agency

Libby Schaaf Oakland Mayor's Appointee

James P. Spering Solano County and Cities

Adrienne J. Tissier
San Mateo County

Scott Wiener
San Francisco Mayor's Appointee

Amy Rein Worth Cities of Contra Costa County

> Steve Heminger Executive Director

Alix Bockelman
Deputy Executive Director, Policy

Andrew B. Fremier
Deputy Executive Director, Operations

December 30, 2015

TO: Federal Highway Administration, Federal Transit Administration, Interested Agencies, Organizations and Individuals

RE: Annual Listing of Federally Obligated Projects for Federal Fiscal Year 2014-15

The Moving Ahead for Progress in the 21st Century (MAP-21) Act requires the Metropolitan Transportation Commission to publish a listing of projects using federal funds obligated in the previous federal fiscal year. The Annual Listing of Federally Obligated Projects ("Annual Listing") provides a record of project delivery and promotes awareness of government spending on transportation projects.

The Annual Listing includes explanatory text, as well as summary listings by categories such as mode, system, and fund source. Additionally, the Annual Listing includes a glossary of the commonly used abbreviations and acronyms to help the public better understand the listing.

MAP-21 also encourages cooperation among the state transportation agency (Caltrans), public transit operators, and MTC to develop this Annual Listing. As a part of our development process, MTC distributed the draft Annual Listing to the Bay Area Partnership Working Groups and stakeholders for comment. The information comes from data compiled by Caltrans and MTC. For the last federal fiscal year (2014-15), the region obligated approximately \$952 million in federal transportation funds.

The Annual Listing has two sub-listings: road and highway projects, and transit projects. Information for the road and highway project listing includes obligation of fund sources such as the Surface Transportation Program (STP), the Congestion Mitigation and Air Quality Improvement (CMAQ) Program, and miscellaneous earmarks. The sources of this information are Caltrans and MTC. The second table, for transit, includes obligation of fund sources such as Federal Transit Administration Sections 5307, 5337 and 5309, and the source is MTC.

The enclosed document is available through the Internet at the MTC home page:

http://www.mtc.ca.gov/our-work/fund-invest/federal-funding/project-delivery

Annual Listing of Federally Obligated Projects, FFY 2014-15 December 30, 2015 Page 2

If you have any questions regarding the Annual Listing, please contact Kenneth Kao of MTC's Programming and Allocations Section by phone at (510) 817-5768 or by e-mail at: kkao@mtc.ca.gov.

Thank you for your interest in the FFY 2014-15 Annual Listing of Federally Obligated Projects.

Sincerely,

Anne Richman

Director, Programming and Allocations

Aune Riche

AR:ma

J:\PROJECT\Funding\T4-MAP21\MAP21 - Annual Reporting\FY 2014-15 Annual Listing\Annual Listing_Public Release Letter_FFY14-15_new.docx

Attachment: FFY2014-15 Annual Listing of Federally Obligated Projects

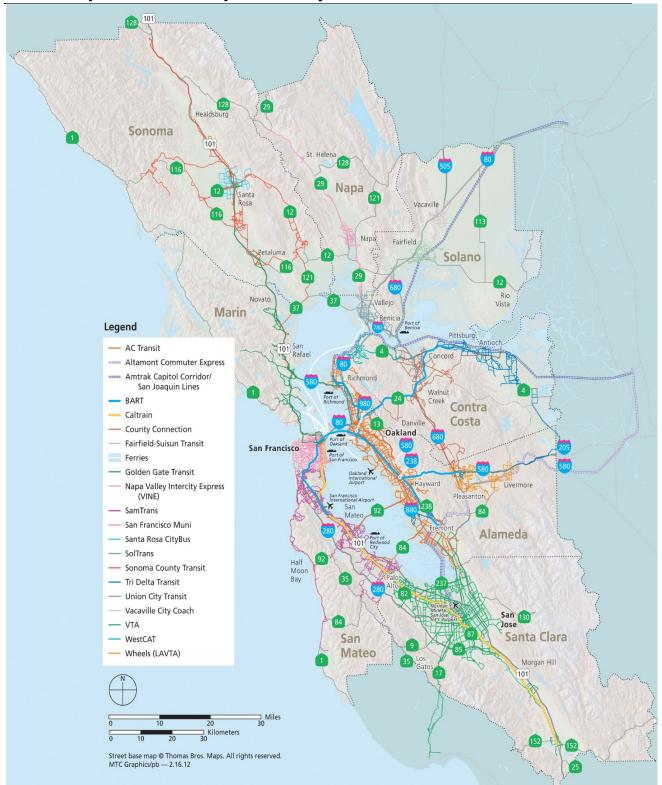
Annual Listing of Federally Obligated Projects FFY 2014-15

Federal Fiscal Year 2015 (October 1, 2014– September 30, 2015)



METROPOLITAN
TRANSPORTATION
COMMISSION

Nine-County San Francisco Bay Area Transportation Network



About this Document

The Metropolitan Transportation Commission, as the Metropolitan Planning Organization (MPO) for the nine-county San Francisco Bay Area, is required by federal law to publish a listing of projects that obligated federal transportation funds in the previous year.

The purpose of this document is to provide a record of project delivery, increase public awareness of government spending on transportation projects, and demonstrate continued coordination between the various agencies responsible for implementing the projects programmed in the region's Transportation Improvement Program, or TIP, including MTC, the California Department of Transportation (Caltrans), the nine Bay Area Congestion Management Agencies (CMAs), and the various regional public transportation operators.

Obligation

- The term obligation means that a project sponsor has received federal authorization to begin work on a phase of a project and a commitment from the federal government to reimburse the project sponsor for eligible expenses.
- A project that has obligated funds during the year was not necessarily completed or initiated during the year.
- The amount of funds obligated on a project during the year is not necessarily representative of the total cost of that project.

This document is available for download on the MTC website at http://mtc.ca.gov/our-work/fund-invest/federal-funding/project-delivery.

About the Metropolitan Transportation Commission

Created by the state Legislature in 1970 (California Government Code § 66500 *et seq.*), the Metropolitan Transportation Commission (MTC) is the transportation planning, coordinating and financing agency for the nine-county San Francisco Bay Area. The Commission's work is guided by a 21-member policy board.

Federal Framework

Over the years, state and federal laws have given MTC an increasingly important role in financing Bay Area transportation improvements. At the federal level, beginning with the Intermodal Surface Transportation Efficiency Act (ISTEA) of 1991, Metropolitan Planning Organizations (MPOs) like MTC have been responsible for selecting the mix of transportation projects best suited to meet their region's needs. Recent federal authorizations are summarized below.

• Fixing America's Surface Transportation (FAST) Act:

Congress reaffirmed MPOs' role in transportation financing in 2015 with the passage of the most recent federal transportation authorization, the Fixing America's Surface Transportation (FAST) Act, signed into law in December 2015. The FAST Act is effective October 1, 2015.

Moving Ahead for Progress in the 21st Century (MAP-21)

Prior to the FAST Act, the federal framework for surface transportation came from the Moving Ahead for Progress in the 21st Century (MAP-21) Act, the first long-term

federal highway/transit authorization bill enacted since 2005. Signed by President Obama in July 2012, MAP-21 authorized \$105 billion for federal highway and transit programs through FFY 2014. In FFY 2015, Congress passed a series of extensions to extend MAP-21 until a new long-term federal highway/transit authorization bill could be approved.

This annual obligation listing report covers the MAP-21 extension for FFY 2014-15.

Regional Transportation Plan: Plan Bay Area

As the agency responsible for transportation planning in the nine-county San Francisco Bay Area, MTC is responsible for adopting the Bay Area's regional transportation plan. The current plan, known as *Plan Bay Area*, was adopted by the Commission on July 18, 2013.

The plan establishes the long-range goals for the region, and identifies a set of investments and strategies to implement them. Updated every four years to reflect new planning priorities and changing projections of growth and travel demand, the long-range plan must be based on a realistic forecast of future revenues. Taken as a whole, the projects included must also help improve regional air quality. *Plan Bay Area* can be found at the MTC website at http://mtc.ca.gov/our-work/plans-projects/plan-bay-area-2040/plan-bay-area.

Federal Funding in Plan Bay Area

A variety of sources are required to fund the set of investments included in the plan. Over the 28-year period of *Plan Bay Area* (2013-2040), federal funds represent approximately 11% of the revenues for the Bay Area's planned surface transportation investments.

As a reminder, this obligation report is limited to federal funds and does not represent all revenues that have been expended on transportation in a given year.

Transportation Improvement Program

With the long-range plan in place, the Transportation Improvement Program, or TIP, serves as a short range programming document for projects which are to be undertaken in the next few years. The TIP sets forth the region's investment priorities for transit and transit-related improvements, highways and roadways, bicycle and pedestrian, and other surface transportation improvements in the nine-county San Francisco Bay Area. Only projects consistent with the regional transportation plan's financially-constrained list may be placed in the TIP for federal funding. In addition, in order for a project to obligate federal funds, the project's funding must be included in the TIP.

Projects in the TIP

The TIP is a comprehensive listing of all Bay Area transportation projects that receive federal funds, are regionally significant, or are subject to a federally-required action such as a review for impacts on air quality.

MTC's TIP for the San Francisco Bay Area can be found online at:

http://mtc.ca.gov/our-work/fundinvest/transportation-improvementprogram.

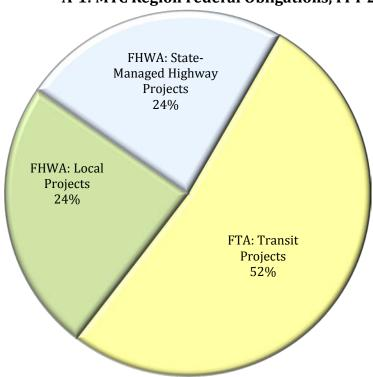
By law, the TIP must be adopted at least once every four years, cover at least a four-year period, and contain a priority list of projects grouped by year. Further, the TIP must be

financially constrained by year (meaning that the amount of dollars programmed must not exceed the amount of dollars estimated to be available). Federal regulations also require an opportunity for public comment prior to TIP approval.

The 2015 TIP, which covered federal fiscal year 2014-15, was approved by the Federal Highway Administration and Federal Transit Administration on December 15, 2014.

Annual Obligated Project Listing Summary

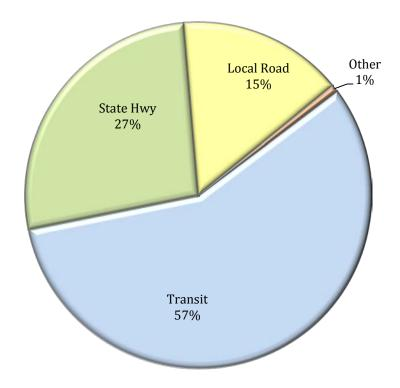
This annual listing shows that approximately \$952 million of federal funds were obligated in the MTC region in FYY 2014-15. Of this amount, nearly half, or \$456 million, was obligated by the Federal Highway Administration (FHWA) for highway, local road, bicycle and pedestrian facilities, transportation enhancement, and air quality projects. Of this amount, the California State Department of Transportation (Caltrans) obligated 24% for state highway related projects. Local agencies obligated another 24% for local projects on and off the state highway system. Over half, or \$496 million, of the funds were obligated by the Federal Transit Administration (FTA) for transit projects. Chart A-1 illustrates the breakdown of obligations by obligating agency.



A-1: MTC Region Federal Obligations, FFY 2014-15

Obligating Agency	Total Obligations*	Percent of Total
Federal Transit Administration:	\$496 million	52%
Transit Projects		
Federal Highways Administration:	\$230 million	24%
Local Projects		
Federal Highways Administration:	\$226 million	24%
State-Managed Highway Projects		
Total	\$952 million	100.0%

^{*} Total Obligation Amount, rounded to the nearest million dollar. (Figures may not add up due to rounding.) Negative numbers indicate a deobligation, where the federal funding commitment is no longer needed for the project.

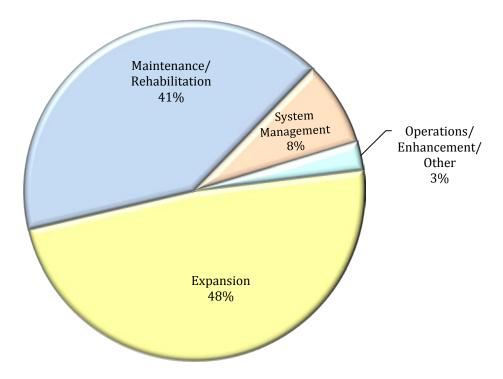


A-2: MTC-Region Federal Obligations by System, FFY 2014-15

System	Total Obligations*	Percent of Total
Transit	\$544 million	57%
State Highway	\$255 million	27%
Local Road	\$147 million	15%
Other (Public Land/Trail/Region/Freight/Port)	\$6 million	1%
Total	\$952 million	100%

^{*} Total Obligation Amount, rounded to the nearest million dollar. (Figures may not add up due to rounding.) Negative numbers indicate a deobligation, where the federal funding commitment is no longer needed for the project.

Chart A-2 above shows all federal obligations in the MTC region, broken down by system. The largest system receiving federal obligations in FFY 2014-15 was transit, making up 57% of all obligations, or \$544 million. Transit obligations include funding transferred from FHWA to FTA. State highway projects received the second largest amount of obligations, at 27%. Local road projects received 15% of all obligations. The remaining FFY 2014-15 federal obligations were for projects categorized as either Regional, Public Land, Trail, or Freight/ Port systems.



A-3: MTC-Region Federal Obligations by Purpose, FFY 2014-15

Purpose/System	Total Obligations*	Percent of Total
Expansion	\$460 million	48%
Transit	\$352 million	77%
State Highway	\$86 million	19%
Local Road/ Public Land/ Freight/ Rail	\$22 million	5%
Maintenance/Rehabilitation	\$390 million	41%
Transit	\$164 million	42%
State Highway	\$143 million	37%
Local Road/ Public Land	\$83 million	21%
System Management	\$77 million	8%
Local Road	\$33 million	42%
State Highway	\$26 million	34%
Transit/ Region	\$18 million	23%
Operations/ Enhancements/ Other	\$26 million	3%
Total	\$952 million	100%

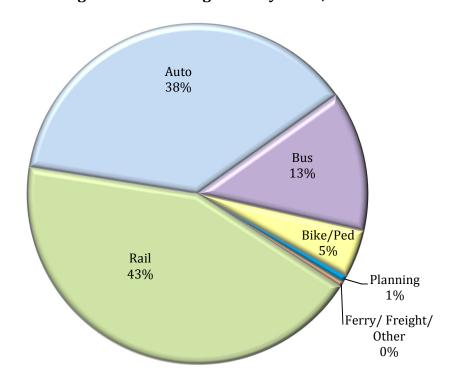
^{*} Total Obligation Amount, rounded to the nearest million dollar. (Figures may not add up due to rounding.) Negative numbers indicate a deobligation, where the federal funding commitment is no longer needed for the project.

Chart A-3 above illustrates all obligations in the MTC region, broken down by purpose and system. Nearly half of all federal investments (48%) expand our highways, transit, and local roads, another 41% is for ongoing maintenance and rehabilitation of the region's

transportation infrastructure, 8% is to manage the system more efficiently, and 3% is for operating, enhancements, and other investments.

In FFY 2014-15, transit expansion received the largest amount of federal obligations, making up 37% of all obligations, or about \$352 million. Transit maintenance obligated the second highest amount of federal funds, with 17% or \$164 million. State Highway maintenance obligated the third highest amount of federal funds, with 15% or \$143 million of federal funds.

Chart A-4 below illustrates the total obligations by mode in the MTC region. The modes tracked are Auto, Bike/Pedestrian, Rail, Freight, Bus, Ferry, Planning and Other. In FFY 2014-15, Rail projects received the most obligations at 43%, or \$413 million in obligations, with \$314 million of those obligations being focused on expansion to the transit system. The second highest obligations were applied to Auto with 38%, or \$358 million of all obligations, with \$225 million of those obligations being focused on maintenance and rehabilitation to the auto system.



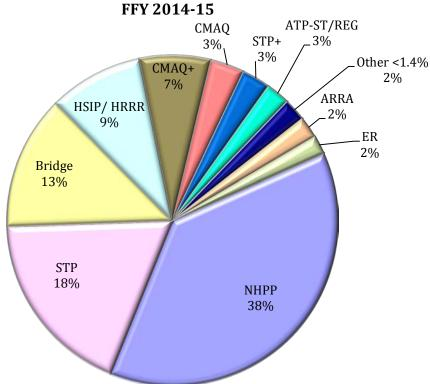
A-4: MTC-Region Federal Obligations by Mode, FFY 2014-15

Mode/Purpose	Total Obligations*	Percent of Total
Rail	\$413 million	
		43%
Expansion	\$314 million	76%
Maintenance/Rehabilitation	\$94 million	23%
System Management	\$5 million	1%
Auto	\$358 million	38%
Maintenance/Rehabilitation	\$225 million	63%
Expansion	\$89 million	25%
System Management	\$34 million	10%
Operations/Enhancement/Other	\$9 million	2%
Bus	\$127 million	13%
Maintenance/Rehabilitation	\$64 million	50%
Expansion	\$38 million	30%
System Management	\$14 million	11%
Operations/Enhancement/Other	\$11 million	9%
Bike/Ped	\$43 million	5%
Expansion	\$20 million	46%
System Management	\$17 million	40%
Operations/Enhancement/Other	\$5 million	12%
Maintenance/Rehabilitation	\$1 million	2%
Planning	\$6 million	1%
Ferry/Freight/Other	\$5 million	0%
Total	\$952 million	100%

^{*} Total Obligation Amount, rounded to the nearest million dollar. (Figures may not add up due to rounding.) Negative numbers indicate a deobligation, where the federal funding commitment is no longer needed for the project.

Obligated Project Table Charts

The charts on the following pages illustrate the breakdown of obligations by fund program based on data provided in Tables 1 and 2, respectively.



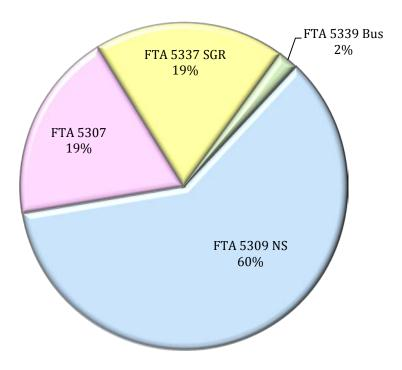
B-1: FHWA Locally and State-Managed Project Obligations,

Fund Program	Total	Percent of
	Obligations*	Total
National Highway Performance Program (NHPP)	\$172 million	38%
Surface Transportation Program (STP)	\$83 million	18%
Bridge Program	\$60 million	13%
Highway Safety Improvement Program (HSIP/ HRRR)	\$42 million	9%
Congestion Mitigation Air Quality Improvement –Flex Transfers	\$31 million	7%
to FTA (CMAQ+)		
Congestion Mitigation Air Quality Improvement (CMAQ)	\$15 million	3%
Surface Transportation Program – Flex Transfers to FTA (STP+)	\$13 million	3%
Active Transportation Program - State and Regional (ATP-	\$11 million	2%
ST/REG)		
Other (<1.4%) (Misc. Earmarks, SRTS, RIP-TE)	\$10 million	2%
American Recovery and Reinvestment Act (ARRA)	\$10 million	2%
Emergency Relief (ER)	\$8 million	2%
Total	\$456 million	100%

^{*} Total Obligation Amount, rounded to the nearest million dollar. (Figures may not add up due to rounding.) Negative numbers indicate a deobligation, where the federal funding commitment is no longer needed for the project.

Chart B-1 shows that the largest share of funding obligated by FHWA was National Highway Performance Program (NHPP) projects, which accounted for 38% of obligations of all federal funds, or \$172 million. STP projects, with total obligations of about \$83 million, or 18%, were the second highest obligations. These funds obligated are mainly used for roadway and transit rehabilitation needs. The Bridge Program (Bridge) accounted for \$60 million, or 13% of the total projects obligated. The High Risk Rural Roads (HRRR/HR3) program merged with Highway Safety Improvement Program (HSIP) as a result of MAP-21 and made up 9%, or \$42 million, of obligated funds. A combination of CMAQ and CMAQ flexible (CMAQ+) projects obligated about 10% or \$47 million. The region used CMAQ funds for a number of bicycle and pedestrian improvement and other significant air quality improvement projects. The CMAQ flexible funds were transferred from FHWA to be utilized in FTA grants for a variety of transit needs. The Active Transportation Program – State and Regional (ATP-ST/REG) debuted this year with obligations totaling \$11 million.

- The obligations accounting for \$10 million or 2% are for projects classified under "Other (<1.4%)" funds, including programs such as:
 - Miscellaneous Earmarks (e.g., Non-motorized Transportation, Rail and Highway Crossing Hazard Elimination, Urban Mobility)
 - Transportation Enhancement (RIP-TE)
 - Public Land Highways (PLH)
 - Safe Routes to School (SRTS)
 - Value Pricing Parking (VPP)
 - o Transportation Investment Generating Economic Recovery Cycle 2 (TIGERII)



B-2: FTA Transit Obligations, FFY 2014-15

Fund Program	Total Obligations*	Percent of Total
FTA Section 5309 New Starts (NS)	\$300 million	60%
FTA Section 5307 Urbanized Area	\$93 million	19%
FTA 5337 State of Good Repair (SGR)	\$93 million	19%
FTA Section 5339 Bus	\$10 million	2%
Total	\$496 million	100%

^{*} Total Obligation Amount, rounded to the nearest million dollar. (Figures may not add up due to rounding.) Negative numbers indicate a deobligation, where the federal funding commitment is no longer needed for the project.

Chart B-2 shows the breakdown of FTA obligations in FFY 2014-15. The largest share of obligations was for FTA Section 5309 New Starts (NS) which account for 60% of FTA-obligated funds, or \$300 million. FTA section 5337 State of Good Repair (SGR) account for \$93 million, or 19% of the FTA obligations. MAP-21 introduced the new formula-based FTA section 5337 SGR program which is dedicated to repairing and upgrading the nation's rail transit systems, along with bus rapid transit (BRT) and bus service operating in HOV lanes. FTA section 5307 account for 19% of FTA-obligated funds, or about \$93 million. Section 5307 funds can be used for a variety of purposes, including bus purchases, maintenance, facility improvements, and other capital projects as well as maintenance and, in certain circumstances, operating costs. A portion of FTA section 5307 funds were obligated for the Lifeline Transportation Program projects that enhance mobility of low-income residents; the remaining funds were obligated for State of Good Repair (SGR) capital projects and operating costs. FTA section 5339 Bus funds make up a total of 2% of FTA-obligated funds, or \$10 million.

Annual Obligated Projects Listing Explanation

There are two tables included in the listing at the end of this report:

- Table 1: FHWA State and Locally-Managed Projects obligated, sorted by county, implementing agency, and primary mode. This list includes projects from fund sources such as Surface Transportation Program (STP), Congestion Mitigation Air Quality Improvement (CMAQ), and Federal High-Priority earmarks. Funds transferred to FTA are marked with a "+" after the fund source. State-managed projects include funds obligated by Caltrans for work on the state highway system, and include fund sources such as Emergency Relief (ER), Interstate Maintenance (IM), and National Highway System (NHS) funds.
- Table 2: FTA Transit obligations, sorted by transit operator and primary mode. This list includes all funds obligated directly through FTA.

The columns in the listing include:

- TIP ID, the identification code for the project in MTC's TIP. State-Managed (Caltrans) projects do not have this field available, and are noted by a "N/A" or a Caltrans Expenditure Authorization (EA) ID in that field.
- Project Title and Description
- Fund Source, indicating the obligated fund source
- Federal Project ID, indicating the federal project identification code (for FTA obligations, this is the grant number)
- Total Obligation Amount, rounded to the nearest dollar. Negative numbers indicate a deobligation, where the federal funding commitment is no longer needed for the project. For additional information, please contact Caltrans or the project sponsor.
- Obligation Date, indicating the date FHWA or FTA obligated the funds
- 2015 Programmed Amount, the Federal amount programmed in FFY 2014-15 only. Please note that blank fields in this column indicate funds obligated were programmed in a year other than FFY 2014-15;
 - o These amounts were current in the 2015 TIP as of December 2, 2015.
 - Please note that if there are multiple obligations for each TIP ID, the 2015
 Programmed Amount will also be displayed multiple times.
 - Some projects may have been obligated in advance of the TIP program year through the Expedited Project Selection Process (EPSP), which is allowed under federal regulations.
- Future Funding (by TIP ID), the amount programmed in the current TIP, rounded to the nearest dollar;
 - o These amounts were current in the 2015 TIP as of December 2, 2015.
 - o Please note that if there are multiple obligations for each TIP ID, the future funding amount will also be displayed multiple times.

Caltrans may have additional information regarding the obligations they manage. Many of the funds Caltrans obligates for the State Highway System are programmed in the TIP and obligated at the beginning of the year as a lump sum.

Please note that due to the continuing conflict over whether the California Public Employees' Pension Reform Act (PEPRA) conflicts with Federal transit labor protections and to delayed apportionments, many transit agencies were forced to submit partial grants in FFY 2014-15, or to delay submitting grants until FFY 2015-16. As a result, there are less FTA transit obligations in the period of this Annual Listing, FFY 2014-15, compared to FFY 2013-14.

The Use of Toll Credits (TC)

Federal-aid highway projects typically require the project sponsors to provide a certain amount of non-federal funds as match to the federal funds. For example, STP-funded projects require a minimum of 11.47% of non-federal match funds. Through the use of toll credits, the non-federal share match requirement can be met by applying an equal amount of toll credit and therefore allow a project to be funded with up to 100% federal funds for federally participating costs.

The amount of credit a state can earn is determined by the amount of toll revenue used for capital expenditures to build or improve public highway facilities. Once a credit amount is appropriately established, this credit will remain available until used by the state. The state is required to track the use of toll credit on a project-by-project basis and report such use to FHWA on a regular basis.

Annual Obligation Listing Highlights

Below are the projects with the highest obligation amount in FFY 2014-15 for each of the attached tables.

Table 1: FHWA State and Locally-Managed Project Obligations, Top 10 Obligations Overall

Agency	Project Title	Total
State-Managed	Marin & Sonoma Counties on US 101, San Antonio Curve Correction (toll credits)	\$61,905,490
State-Managed	San Francisco on Rte US-101 from PM 8.8-9.2, Doyle Dr Replacement, Replace/Rehabilitate Roadway	\$43,084,632
ACTC	In/Near Livermore & Pleasanton from South of Ruby Hill Drive to North of Concannon Blvd, Widen and Upgrade 2.8 miles of SR 84 (toll credits)	\$32,557,100
State-Managed	In San Mateo County on US 101 in the City of Burlingame, Reconfigure the Broadway Interchange (toll credits)	\$18,989,548
San Francisco County	Fourth St Bridge (China Basin) Bridge No 34c-0027, Seismic Retrofit & HBRR Rehabilitation	\$11,413,382
SFMTA	Additional Light Rail Vehicles to Expand Muni Rail	\$10,227,539
SFMTA	SFMTA: Muni Forward Capital Implementation Program	\$9,123,591
Contra Costa County	Bridge 28C0024, Orwood Road Bridge Replacement	\$8,372,700
VTA	VTA: Preventive Maintenance	\$8,000,000
State-Managed	On SR 29 about 6 Miles North of the City of Calistoga at Troutdale Creek Bridge, Replace Bridge and Realignment (toll credits)	\$7,337,800

Table 2: Federal Transit Administration Obligated Projects, Top 10 Obligations

Operator	Project Description	Obligation Amount
VTA	BART - Warm Springs to Berryessa Extension	\$150,000,000
SFMTA	SF Muni Third St LRT Phase 2 - New Central Subway	\$150,000,000
BART	BART Car Exchange (Preventive Maintenance)	\$46,038,405
SFMTA	SFMTA: Purchase 60' expansion motor coaches	\$30,500,000
SFMTA	SFMTA Replacement of (98) 60' Motor Coaches	\$20,000,000
SFMTA	SFMTA - Replacement of (67) 40' Motor Coaches	\$16,317,069
BART	BART: Rail, Way and Structures Program	\$13,147,345
SFMTA	SFMTA Replacement of (98) 60' Motor Coaches	\$8,365,234
BART	BART Train Control Renovation	\$8,340,085
Caltrain	San Mateo Bridges Replacement	\$7,100,000

Listing of Commonly Used Abbreviations

Below is a listing of commonly-used abbreviations in this document and their meanings.

Abbreviation	Meaning
ALA	Alameda
AC	Advance Construction
AC Transit	Alameda-Contra Costa Transit District
ACCMA	Alameda County Congestion Management Agency
ACTC	Alameda County Transportation Commission
ADA	Americans with Disabilities Act
ARRA	American Recovery and Reinvestment Act
ATP – REG	Active Transportation Program – Regional Program
ATP-ST	Active Transportation Program – State Program
BAAQMD	Bay Area Air Quality Management District
BART	Bay Area Rapid Transit District
BR	Bridge
BRT	Bus Rapid Transit
Caltrain/JPB	Caltrain / Peninsula Joint Powers Board
Caltrans	California Department of Transportation
CC	Contra Costa
CCAG	[San Mateo] Cities/County Associated Governments
CCCTA	Central Contra Costa Transit Authority
CCTA	Contra Costa Transportation Authority
CCTV	Closed-Circuit Television
CHP	California Highway Patrol
CMA	Congestion Management Agency
CMAQ	Congestion Mitigation Air Quality Improvement
CO	County
CON	Construction
DPW	Department of Public Works
E/B	Eastbound
E/0	East of
EA	Expenditure Authorization
EBRPD	East Bay Regional Parks District
ECCTA	Eastern Contra Costa Transit Authority
ENV	Environmental
ER	Emergency Relief (or Response)
Fed Disc	Federal Discretionary
FFY	Federal Fiscal Year
FHWA	Federal Highway Administration
FTA	Federal Transit Administration
FTA 5307	Federal Transit Administration section 5307 Urbanized Area
FTA 5307 TCP	Federal Transit Administration section 5307 Transit Capital Priorities
FTA 5309 FG	Federal Transit Administration section 5309 - Fixed Guideways
FTA Ear 5309 Bus	Federal Transit Administration section 5309 Earmark – Bus
FTA Ear 5309 NS	Federal Transit Administration section 5309 Earmark – New Starts

Abbreviation	Meaning
FTA 5308 CF	Federal Transit Administration section 5308 Clean Fuel
FTA 5317 NF	Federal Transit Administration section 5317 New Freedom
FTA 5320 TIPP	Federal Transit Administration section 5320 Transit in Parks Program
FTA 5337 SGR	Federal Transit Administration section 5337 State of Good Repair
FTA 5339 Bus	Federal Transit Administration section 5339 Bus
FFY	Federal Fiscal Year
FY	Fiscal Year
GGBHTD	Golden Gate Bridge, Highway, and Transportation District
HBP	Highway Bridge Program
HE	Hazard Elimination
НОТ	High Occupancy – Toll
HOV	High Occupancy Vehicle
HPP	High Priority Program
HRRR, HR3	High Risk Rural Roads
HSIP	Highway Safety Improvement Program
I/C	Interchange
I/S	Intersection
IBRC	Innovative Bridge Research and Construction
IIP	Infrastructure Investment Program
IM	Interstate Maintenance
ISTEA	Intermodal Surface Transportation Efficiency Act
ITS	Intelligent Transportation Systems
JARC	Job Access and Reverse Commute
LAVTA	Livermore Amador Valley Transit Authority
LTAP	Local Technical Assistance Plan
MAP-21	Moving Ahead for Progress in the 21st Century
MCTD	Marin County Transit District
MPO	Metropolitan Planning Organization
MTC	Metropolitan Transportation Commission
N/B	Northbound
N/0	North of
NCTPA	Napa County Transportation Planning Agency
NII	National Infrastructure Investment
NHS	National Highway System
NHPP	National Highway Performance Program
NWPRR	Northwestern Pacific Railroad
OA	Obligation Authority
OC, O/C	Overcrossing
PBA	Plan Bay Area
PCC	Portland Cement Concrete
PE	Preliminary Engineering
PEPRA	California Public Employees' Pension Reform Act
PLH	Public Land Highway
PM	Postmile

Abbreviation	Meaning
PNRS	Projects of National or Regional Significance
PS&E	Plans, Specifications, and Estimates
PTAP	Pavement Technical Assistance Program
RBP	Regional Bicycle/Pedestrian
ROW, R/W, RW	Right of Way
RTP	Regional Transportation Plan
RTPA	Regional Transportation Planning Agency
S/B	Southbound
S/0	South of
SAFETEA	Safe, Accountable, Flexible, Efficient Transportation Equity Act
SamTrans	San Mateo County Transit District
SC, SCL	Santa Clara
SCTA	Sonoma County Transportation Authority
SF	San Francisco
SFMTA	San Francisco Municipal Transportation Agency
SFCTA	San Francisco County Transportation Authority
SGR	State of Good Repair
SHOPP	State Highway Operations and Protection Program
SM	San Mateo
SR	State Route
SRTS, SR2S	Safe Routes to Schools
STA	Solano Transportation Authority
STIP	State Transportation Improvement Program
STP	Surface Transportation Program
T-2035	Transportation 2035 (MTC's RTP)
TAM	Transportation Authority of Marin
TAP	Transportation Alternative Program
ТВЈРВ	Transbay Joint Powers Board Toll Credits
TC TCA	
TCA	Transit Capital Assistance Transit Capital Priorities
TE	Transportation Enhancements
TEA	Transportation Emancements Transportation Enhancement Activities
TETAP	Traffic Engineering Technical Assistance Program
TIP	Transportation Improvement Program
TIGERII	Transportation Investment Generating Economic Recovery Cycle 2
TMC	Traffic Management Center
TMP	Traffic Management Plan
TOS	Traffic Operations System
UA, UZA	Urbanized Area
UC, U/C	Undercrossing
VPP	Value Pricing Parking
VTA	Santa Clara Valley Transportation Authority
W/B	Westbound
W/O	West of

Abbreviation	Meaning
Westcat	Western Contra Costa Transit Authority
WETA	Water Emergency Transportation Authority
ZEB	Zero-Emissions Bus

Further Information

For additional information regarding specific projects contained within this report, please contact the project sponsor.

For additional information about this report or federal programming and obligations in general, please visit our website at:

http://www.mtc.ca.gov

Or, you may contact the following staff persons at MTC's Programming and Allocations section:

Name	Title	Phone	E-Mail
Marcella Aranda	Program Analyst	(510) 817-5814	maranda@mtc.ca.gov
Kenneth Kao	Project Manager	(510) 817-5768	kkao@mtc.ca.gov
Ross McKeown	Program Manager	(510) 817-5842	rmckeown@mtc.ca.gov
Anne Richman	Section Director	(510) 817-5722	arichman@mtc.ca.gov

	TABLE 1: FIWA LOCALLY AND STATE-MANAGED PROJECTS OBLIGATIONS, FFT 2014-15								
County	TIP ID/ EA	Agency	Project Name	Program	Federal Project ID	Oblig Date	Oblig Amount*	Funding Later than 2015	
Alameda	ALA150004	AC Transit	AC Transit: East Bay Bus Rapid Transit	CMAQ+	FTACML-6002024	08/05/2015	\$1,185,376		
Alameda	ALA150020	AC Transit	AC Transit: South County Corridors	CMAQ+	FTACML-6002023	05/15/2015	\$5,000,000		
Alameda	ALA050009	ACTC	I-580 Castro Valley Interchange Improvements	STP	STPL-6430001	12/15/2014	(\$284,850)		
Alameda	ALA050009	ACTC	I-580 Castro Valley Interchange Improvements	EARMARK - HPP	STPL-6430001	12/15/2014	(\$231,706)		
			In/Near Livermore & Pleasanton From S/O Ruby Hill Drive to N/O						
Alameda	ALA050014	ACTC	Concannon Blvd, Widen and Upgrade 2.8 Miles of SR 84 (TC)	STP	STP-P084042	09/15/2015	\$32,557,100		
Alameda	ALA050018	ACTC	Grand/MacArthur Bus Improvements	CMAQ	CML-6273038	07/15/2015	\$21,722		
			I-580-Alameda County Greenville Rd to Hacienda Dr., Widen Fwy to			, ,			
Alameda	ALA070020	ACTC	Construct HOV Lane	CMAQ	HPLUL-6204071	02/02/2015	(\$49,366)		
			I-580-Alameda County Greenville Rd to Hacienda Dr., Widen Fwy to			, ,	(, , , ,		
Alameda	ALA070020	ACTC	Construct HOV lane	EARMARK - HPP	HPLUL-6204071	02/02/2015	(\$1,804,261)		
Alameda	ALA090004	ACTC	I-580 WB HOT Corridor Project	TCRP - IM	ESPL-6273056	02/18/2015	\$1,000,000		
			San Leandro St. Oakland Coliseum BART to 85th Ave., Bicycle and	-		0=/=0/=0=0	+ = , 0 0 0 , 0 0 0		
Alameda	ALA110011	ACTC	Pedestrian Path	TIGERII	TGR2DGL-6480003	08/28/2015	\$300.000		
Alameda	ALA150008	ACTC	East Bay Greenway	ATP-ST	ATPL-6480010	03/26/2015	\$2,656,000		
Alameda	ALA070022	Alameda (City)	City of Alameda - Park St Streetscape	EARMARK	TCSPL-5014040	11/21/2014	\$254,934		
Alameda	ALA110084	Alameda (City)	Park St. Corridor Safety & Operation Improvement	HSIP	HSIPL-5014038	05/13/2015	\$607,050		
Alameda	ALA130022	Alameda (City)	Alameda City Complete Streets	STP	STPL-5014041	05/07/2015	\$504,900		
Alameda	ALA050035	Alameda County	Cherryland/Ashland/CastroValley/Fairview SidwlkImp	EARMARK - TCSP	DEMO05L-5933123	08/20/2015	(\$67,391)		
Alameda	ALA050035	Alameda County	Cherryland/Ashland/CastroValley/Fairview SidwlkImp	EARMARK - TCSP	DEMO05L-5933123	08/28/2015	\$67,391		
Alameda	ALA050035	Alameda County	Cherryland/Ashland/CastroValley/Fairview Sidwikimp	CMAQ	CML-5933127	03/19/2015	\$300,000		
Alailleua	ALAUSUUSS	Alaineua County	Various Local Roadways within Alameda County. Sidewalk	CMAQ	CML-3933127	03/19/2013	\$300,000		
Alamada	ALA050035	Alamada Cameta		STP	CMI 5022127	00/20/2015	¢27.100		
Alameda	ALAUSUUSS	Alameda County	Improvements Tesla Rd., Mountain House Rd., Greenville RdAlameda County Rural	311	CML-5933127	08/28/2015	\$27,100		
A1	AT A000000	Al d. C		CTD	CTD1 F022440	02/02/2015	(42)		
Alameda	ALA090069	Alameda County	Rd, pavement rehab.	STP	STPL-5933110	02/03/2015	(\$2)		
Alameda	ALA110047	Alameda County	Alameda Co Patterson Pass Road HR3	HRRR	HRRRL-5933089	03/19/2015	\$717,300		
Alameda	ALA110049	Alameda County	Foothill & Mines Rd Roadside Obstacle Removal HSIP	HSIP	HSIPL-5933097	05/12/2015	\$426,600		
Alameda	ALA110127	Alameda County	Pedestrian Imp, Ala Co (HSIP6-04-001)	HSIP	HSIPL-5933129	12/04/2014	\$73,700		
Alameda	ALA130018	Alameda County	Alameda Co-Various Streets and Roads Preservation	STP	STPL-5933125	03/06/2015	\$1,800,000		
Alameda	ALA110057	BART	Seismic Retrofit of BART West Oakland Aerials	BRIDGE	STPLZ-6000049	06/16/2015	(\$8,456)		
Alameda	BRT9910003	BART	Various BART Aerial Structures in Oakland, Seismic Retrofit	STP	RPSTPL-6000014	01/16/2015	(\$443,426)		
Alameda	BRT991003	BART	North Oakland Aerial Structures, Seismic Retrofit	STP	STPLZ-6000034	11/26/2014	(\$3,577)		
Alameda	BRT991003	BART	In the Cities of Oakland and Berkeley, Seismic Retrofit-R-Line North Aerials	STP	STPLZ-6000043	11/21/2014	(\$599,290)		
Alameda	VAR110045	BART	BART A Line: Lake Merritt to Coliseum Seismic Retrofit	STP	STPLZ-6000058	04/15/2015	\$3,695,805		
Alameda	VAR110045	BART	A Line: Stations: Fruitvale and Coliseum, Seismic Retrofit	STP	STPLZ-6000060	04/15/2015	\$3,016,056		
Alameda	ALA090062	Berkeley	Berkeley Bay Trail Extension - Segment One	RIP-TE	RPSTPLE-5057038	06/11/2015	(\$53,228)		
Alameda	ALA990078	Berkeley	San Pablo Ave. Corridor in City of Berkeley, Bicycle Related - Other	CMAQ	CML-5057019	03/30/2015	(\$23,579)		
Alameda	ALA130012	Dublin	Dublin Boulevard Preservation	STP	STPL-5432018	02/26/2015	\$470,000		
Alameda	ALA110011	EBPRD	East Bay Parks Green Transportation Initiative	TIGERII	TGR2DG-6075019	07/15/2015	(\$154,822)		
Alameda	ALA130025	Fremont	Fremont City Center Multi-Modal Improvements	STP	STPL-5322055	03/12/2015	\$1,229,258		
			In Fremont: Ardenwood OH, Ardenwood North, Paseo Padre OH, Bridge		211 - 2022000	,,2010	÷ 1,22 2,230		
Alameda	VAR110045	Fremont	Preventative Maintenance	BRIDGE	BPMP-5322047	01/14/2015	(\$198,457)		
Alameda	ALA130013	Hayward	Hayward - Industrial Boulevard Preservation	STP	STPL-5050041	03/26/2015	\$1,265,000		
Alameda	ALA110013	Livermore	Downtown Livermore, Bike & Ped. Trail	CMAQ	CML-5053025	01/06/2015	(\$172,921)		
Alameda	MTC030003	MTC	SF-Oakland Bay Area, Freeway Operation - TOS 08/09	STP	CML-6084082	01/27/2015	(\$473)		
manicua	141 0030003	11110	San Francisco Bay Area, Climate Initiatives Evaluation and	511	GIVIE GUUTUUZ	01/2//2013	(47/3)		
Alameda	REG090066	MTC	Administration	CMAQ	CML-6084165	08/13/2015	(\$400,000)		
Alameda	SF-050043	MTC	City and County of San Francisco, Value Pricing Pilot (VPP)	VPPP	VPPL-6084133	01/05/2015	(\$699)		
Aldilleud	31-030043	MIC	Cedar Blvd Milani Ave. to Central Ave., and Jarvis Ave U.P.R. X to	VIII	ALLF-0004122	01/03/2013	(4099)		
Alamada	AT A110016	Morroule		CTD	CTDI E217014	11 /26 /2014	(\$00.070)		
Alameda	ALA110016 ALA110040	Newark Oakland	Spruce S, Pavement Rehab. Oakland Safe Routes To School (SRTS), Cycle 1	STP SRTS	STPL-5317014	11/26/2014	(\$88,979) (\$113,714)		
Alameda					SRTSL-5012089	12/15/2014	· · · · · · · · · · · · · · · · · · ·		
Alameda	ALA110068	Oakland	Seismic Retrofit of Coliseum Way Bridge (33C0253)	BRIDGE	STPLZ-5012094 HSIPL-5012117	12/10/2014	(\$174,128) \$574,500		
Alameda	ALA110109	Oakland	HSIP5-04-011 W. MacArthur Blvd	HSIP		07/07/2015	\$574,500		
Alameda	ALA110110	Oakland	HSIP5-04-012 98th Ave Corridor	HSIP	HSIPL-5012118	08/11/2015	\$557,600		

TABLE 1: FHWA LOCALLY AND STATE-MANAGED PROJECTS OBLIGATIONS, FFY 2014-15

Marcel		min in / n ·		DEE 1. FIIWA LOCALLI AND STATE-MANAGEDT RO		·		01.11 4	Funding Later
Albaneala ALAL 19015 Oxbland University Recognition Comparison Comparis	County	TIP ID/ EA	Agency	Project Name	Program	Federal Project ID	Oblig Date	Oblig Amount*	
Alameda ALA130016 Oaldand Oaldand Complete Streets STP STPL-5012125 O4/07/2015 S.334000									
Alameda NA150023 Calabard of Dalabard for Share and Date reach Program CAMQ CAMAS-5012133 09/98/2015 \$320,526								. ,	
Alameda RECO90001 Oaldand Oa									
Alameda RECOPPED Oakland Compilance SKTS SKTSL-5012102 O1/06/2015 (5209.818)	Alameda	ALA150023	Oakland	Oakland Car Share and Outreach Program	CMAQ	CMLNI-5012133	09/08/2015	\$320,526	
Alameda Nameda VAR110045 Oakland Various Street and Roadway Rehab, AC Overlay ASSO ASSO Associated Computer Street (CS) STPL-2501208 07/24/2015 S841,035									
Alameda									
Alameda VAR110045 Oala'and 33(02153, Selsonic Betrofit 120	Alameda	REG090025	Oakland		ARRA	ESPL-5012101	10/09/2014	(\$141,103)	
Allameda VAR901007									
Alameda VAR901007 Oakland (Seismic) Dedmont Complete Streets (CS) STP STPL-150003 S12/19/10 S12/000 Alameda ALA13019 Peleannton Repetion STP STPL-150003 S15/000 S12/000 Alameda ALA110129 Peleannton Repetion STP STPL-150003 S15/000 S15/000 Alameda ALA110129 Peleannton Repetion STP STPL-150003 S15/000 S15/000 Alameda ALA101004 Peleannton Condition Street Repetion Street Reption Street Repetion Street Reption S	Alameda	VAR110045	Oakland		BRIDGE	STPLZ-5012028	07/24/2015	\$841,035	
Alameda Al.A130019 Piedmont Piedmont Complete Streets (IS) STP STPL-5156003 08/13/2015 \$129,000 Alameda Al.A110130 Piessanton Bridge No. 320128 Bernal Awa/Jaguna - Painting BRIDGE BIRS-510028 05/22/2015 \$155621 Alameda Al.A101030 Piessanton Strige No. 320128 Bernal Awa/Jaguna - Painting BRIDGE BIRS-510028 05/22/2015 \$155621 Alameda Al.A070054 Persenton Alameda Al.A070054 Persenton Alameda Al.A070054 Alameda Al.A070054 Alameda Al.A070054 Strie-Managed Alameda Al.A070054 Strie-Managed Alameda Al.A050035 Strie-Managed Alameda Al.A050035 Strie-Managed Al.A050035 Al.A0500									
Alameda Al.A110129 Plessanton Bridge No. 3300132 Bernal Awe/Laguna - Painting BRIDGE BRIL-S-101028 05/22/2015 \$156.821				(Seismic)					
Alameda Ala110130 Plessanton 2014 Various Bridges, City of Pleasanton PM00079 BRIDGE BPMP-5101027 05/91/2015 \$5615/003 Alameda Ala7070054 Portof Oaladam California Interre-regional Rail Interrespondal Study EARAMAK: HIP DEMO051-66/0570215 5880-0400 Alameda Ala7030058 San Leandro Boulevard Preservation STP STPL-5041044 04/15/2015 5880-0400 Alameda Ala7030058 San Leandro Boulevard Preservation STP STPL-5041044 04/15/2015 5880-0400 Alameda Ala7050035 State-Managed Meters, CCTV, RWIS & Fiber Optic (TC) Malbert Ave, From 159th Av. to 152nd Ave, Alameda County, Sidewalk STP TSCPL-09CA018 09/03/2015 S270-000 Meters, CCTV, RWIS & Fiber Optic (TC) Malbert Ave, From 159th Av. to 162nd Ave, Alameda County, Sidewalk STP TSCPL-09CA018 09/03/2015 S270-000 Malbert Ave, From 159th Av. to 162nd Ave, Alameda County, Sidewalk Ala7070042 State-Managed 1-800 SH HOV Lanes - Marrios Blvd to Hegenberger Road, HOV Lanes Marrios Blvd Hove Hove Blvd Hov					_			, ,,	
Allameda ALA970054 Port of Oakland California Inter-regional Rail Intermodal Study EARMARK HPP DEMOGS_6697014 03/12/2015 (5800.340)								. ,	
Alameda Ala130008 San Leandro San Le								. ,	
Alameda N/A State-Managed Alameda and San Joaquin Countes at Various Locations, Install Ramp NHP NHP-000C419 09/10/2015 \$5,094,000									
Alameda N/A State-Managed Marbert Aver, Forn 159th Av. To 162nd Ave., Alameda County, Sidewalk STEP TSCPL-09CA018 09/03/2015 (\$27,100)	Alameda	ALA130008	San Leandro		STP	STPL-5041044	04/15/2015	\$804,000	
Alameda ALA050035 State-Managed Maubert Ave, From 159th Av. TO 162nd Ave, Alameda County, Sidewalk Improvements STP TSCPL-09CA018 09/03/2015 (\$27,100)									
Alameda	Alameda	N/A	State-Managed		NHP	NHP-000C419	09/10/2015	\$5,094,000	
Alameda Al.A050035 State-Managed Improvements EARMARK - TCSP TSCPL-09CA018 09/03/2015 (\$67,301) Alameda Al.A070042 State-Managed Improvements EARMARK - TCSP TSCPL-09CA018 09/03/2015 (\$67,301) Alameda Al.A070042 State-Managed Improvements EARMARK - TCSP TSCPL-09CA018 09/03/2015 (\$613) Alameda Al.A070042 State-Managed Improvements EARMARK - TCSP TSCPL-09CA018 09/03/2015 (\$613) Alameda Al.A070042 State-Managed Improvements Improvements EARMARK - TCSP TSCPL-09CA018 09/03/2015 (\$613) Alameda Al.A070042 State-Managed Improvements Impr				Maubert Ave. from 159th Av. TO 162nd Ave., Alameda County, Sidewalk					
Alameda AlA050035 State-Managed Alameda AlA050035 State-Managed Alameda	Alameda	ALA050035	State-Managed		STP	TSCPL-09CA018	09/03/2015	(\$27,100)	
Alameda ALAO70942 State-Managed I-880 SB HOV Lanes - Marina Blwd to Hegenberger STP CM-6273045 06/19/2015 (\$613)									
Alameda ALA070042 State-Managed Interstate 880 Southbound - Marina Bivd to Hegenberger Road, HOV STP STPE-8801069 03/27/2015 (\$288,339)								(\$67,391)	
Alameda ALA070042 State-Managed Lane Extension Landscape Enhancements STP STPE-8801069 03/27/2015 (\$288,339) Alameda MTC050009 State-Managed CTC In Oakland on 1-880 from 238/680 Sep to Blanche St, Rehabilitate Roadway NHS NH-P238009 04/09/2015 S755 Alameda MTC050011 State-Managed State-Managed Oakland on 1-880 from Broadway to Adeline Street. Concrete In M Im-8801062 10/27/2014 (\$138,048) Alameda VAR110003 State-Managed State-Managed Oakland on 1-880 from Route 13/580 Separation to Route 13/24 Separation, Rou	Alameda	ALA070042	State-Managed		STP	CML-6273045	06/19/2015	(\$613)	
Alameda MTC050009 State-Managed CTC In Oakland on I-880 from Broadway to Adeline Street, Concrete In Oakland on I-880 from Broadway to Adeline Street, Concrete In Oakland on I-880 from Broadway to Adeline Street, Concrete In Oakland on I-880 from Broadway to Adeline Street, Concrete In Oakland from Route 13/580 Separation to Route 13/24 Separation, Rehabilitate Pavement (TC) In Oakland from Route 13/580 Separation to Route 13/24 Separation, Rehabilitate Pavement (TC) In Oakland 10 Mile (F) Roston Ave O/C to 0.2 Miles W/O Rt 80/580 NHP NHP-P013027 O9/16/2015 S5,449,000 O9/16/2015 S5,449,000 O9/16/2015 S4,1204,600 O9/16/2015 S4,1204,600 O9/16/2015 S4,1204,600 O9/16/2015 S4,1204,600 O9/16/2015 S4,1204,600 O9/16/2015 S4,1204,600 O9/16/2015 O9/16				Interstate 880 Southbound - Marina Blvd to Hegenberger Road, HOV					
Alameda MTC050009 State-Managed TC	Alameda	ALA070042	State-Managed	Lane Extension Landscape Enhancements	STP	STPE-8801069	03/27/2015	(\$288,339)	
Alameda MTC050011 State-Managed Pavement Overlay on Broadway to Adeline Street, Concrete IM IM-8801062 10/27/2014 (\$138,048)				All Co Rte 238 from 238/680 Sep to Blanche St, Rehabilitate Roadway					
Alameda MTC050011 State-Managed Pavement Overlay on Bridge Structure (TC) IM IM-8801062 10/27/2014 (\$138,048)	Alameda	MTC050009	State-Managed		NHS	NH-P238009	04/09/2015	\$755	
In Oakland from Route 13/580 Separation to Route 13/24 Separation, NHP NHP-P013027 09/16/2015 \$5,449,000				In Oakland on I-880 from Broadway to Adeline Street, Concrete					
Alameda VAR110003 State-Managed Rehabilitate Pavement (TC) In Oakland 0.1 Mile E/O Boston Ave O/C to 0.2 Miles W/O Rt 80/580 In Oakland 0.1 Mile E/O Boston Ave O/C to 0.2 Miles W/O Rt 80/580 In Oakland 0.1 Mile E/O Boston Ave O/C to 0.2 Miles W/O Rt 80/580 NHP NHPI-X001588 05/29/2015 \$1,204,600	Alameda	MTC050011	State-Managed		IM	IM-8801062	10/27/2014	(\$138,048)	
In Oakland 0.1 Mile E/O Boston Ave O/C to 0.2 Miles W/O Rt 80/580 In Oakland 0.1 Mile E/O Boston Ave O/C to 0.2 Miles W/O Rt 80/580 In Oakland 0.1 Mile E/O Boston Ave O/C to 0.2 Miles W/O Rt 80/580 In Oakland 0.1 Mile E/O Boston Ave O/C to 0.2 Miles W/O Rt 80/580 In Oakland 0.1 Mile E/O Boston Ave O/C to 0.2 Miles W/O Rt 80/580 In Oakland 0.1 Mile E/O Boston Ave O/C to 0.2 Miles W/O Rt 80/580 In Oakland 0.1 Mile E/O Boston Ave O/C to 0.2 Miles W/O Rt 80/580 In Oakland on the the Sol of Sol Interchange, Replace Metal Beam Guardrail HSIP NSNHPIG-6801074 09/24/2015 \$940,400 Miles E/O Boston Ave O/C to 0.2 Miles W/O Rt 80/580 In Oakland 0.1 Mile E/O Boston Ave O/C to 0.2 Miles W/O Rt 80/580 In Oakland 0.1 Mile E/O Boston Ave O/C to 0.2 Miles W/O Rt 80/580 In Oakland 0.1 Mile E/O Boston Ave O/C to 0.2 Miles W/O Rt 80/580 In Oakland 0.1 Mile E/O Boston Ave O/C to 0.2 Miles W/O Rt 80/580 In Oakland 0.1 Mile E/O Boston Ave O/C to 0.2 Miles W/O Rt 80/580 In Oakland 0.1 Mile E/O Boston Ave O/C to 0.2 Miles W/O Rt 80/580 In Oakland 0.1 Mile E/O Boston Ave O/C to 0.2 Miles W/O Rt 80/580 In Oakland on Rt 580, 680, 880, 238 In Oakland 0.1 Mile E/O Boston Ave O/C to 0.2 Miles W/O Rt 80/580 In Oakland on Rt 580, 680, 880, 238 In Oakland on Rt 580, 680, 880, 238 In Oakland 0.2 Miles W/Oach Oach Oach Oach Oach Oach Oach Oach									
Alameda VAR110003 State-Managed Iunction, Rehabilitate Pavement (TC) NHP NHPI-X001588 05/29/2015 \$1,204,600	Alameda	VAR110003	State-Managed		NHP	NHP-P013027	09/16/2015	\$5,449,000	
Alameda VAR110004 State-Managed In Dublin at the 580/680 Interchange, Replace Metal Beam Guardrail HSIP NSNHPIG-6801074 09/24/2015 \$940,400 \$10 NSNHPIG-6801074 NSNHPIG-8001074 NSNHPIG-80									
Alameda VAR110004 State-Managed M/Concrete Guardrail HSIP NSNHPIG-6801074 09/24/2015 \$940,400	Alameda	VAR110003	State-Managed		NHP	NHPI-X001588	05/29/2015	\$1,204,600	
Alameda VAR110004 State-Managed On Route 238 (Mission Blvd) to Interstate 680, Construct HSIP HSNHP-P084043 O7/01/2015 \$2,602,200									
Alameda VAR110004 State-Managed Minor Safety Improvements (TC) HSIP HSNHP-P084043 07/01/2015 \$2,602,200	Alameda	VAR110004	State-Managed		HSIP	NSNHPIG-6801074	09/24/2015	\$940,400	
Alameda VAR110004 State-Managed State-Managed Signs and Replace w/ Overhead Signs HSIP HSNHPG-X001586 09/24/2015 (\$188,799)									
Alameda VAR110004 State-Managed Signs and Replace w / Overhead Signs HSIP HSNHPG-X001586 09/24/2015 (\$188,799)	Alameda	VAR110004	State-Managed		HSIP	HSNHP-P084043	07/01/2015	\$2,602,200	
Alameda VAR110004 State-Managed Various Loc, Construct Roadside Paving (TC) Alameda VAR110004 State-Managed Various Loc, Construct Roadside Paving (TC) Alameda VAR110004 State-Managed Amador Valley Blvd, Update Mbgr Transition Railings Alameda VAR110004 State-Managed Transition Railing (Site Group #1) (TC) Alameda VAR110005 State-Managed Transition Railing (Site Group #1) (TC) Alameda VAR110005 State-Managed Construct a Soldier Beam and Lagging Wall (TC) Alameda VAR110005 State-Managed Retaining Wall (TC) Alameda VAR110005 State-Managed Undercrossing, Construct a Soldier Pile Wall and Repair (TC) Alameda VAR110005 State-Managed Undercrossing, Construct a Soldier Pile Wall and Repair (TC) Alameda VAR110005 State-Managed Undercrossing, Construct a Soldier Pile Wall and Repair (TC) Alameda VAR110005 State-Managed Undercrossing, Construct a Soldier Pile Wall and Repair (TC) Alameda VAR110005 State-Managed Undercrossing, Construct a Soldier Pile Wall and Repair (TC) Alameda VAR110005 State-Managed Undercrossing, Construct a Soldier Pile Wall and Repair (TC) Alameda VAR110005 State-Managed Undercrossing, Construct a Soldier Pile Wall and Repair (TC) Alameda VAR110005 State-Managed Undercrossing, Construct a Soldier Pile Wall and Repair (TC) Alameda VAR110005 State-Managed Undercrossing, Construct a Soldier Pile Wall and Repair (TC) Alameda VAR110005 State-Managed Undercrossing, Construct a Soldier Pile Wall and Repair (TC) Alameda VAR110005 State-Managed Undercrossing, Construct a Soldier Pile Wall and Repair (TC) Alameda VAR110005									
Alameda VAR110004 State-Managed Various Loc, Construct Roadside Paving (TC) Alameda VAR110004 State-Managed VAR110004 State-Managed Amador Valley Blvd, Update Mbgr Transition Railings HSIP HSNHPIG-X001593 09/21/2015 \$5,029,900 Alameda VAR110004 State-Managed Transition Railing (Site Group #1) (TC) In Alameda County, on Interstate 580 at Benedict Drive Off Ramp, Alameda VAR110005 State-Managed Construct a Soldier Beam and Lagging Wall (TC) Alameda VAR110005 State-Managed State-Managed Retaining Wall (TC) Alameda VAR110005 State-Managed State-Managed State-Managed VAR110005 State-Managed Retaining Wall (TC) Alameda VAR110005 State-Managed NAR110005 State-Managed Retaining Wall (TC) Alameda VAR110005 State-Managed NAR110005 State-Managed NAR110005 State-Managed Undercrossing, Construct a Soldier Pile Wall and Repair (TC) Alameda VAR110005 State-Managed Undercrossing, Construct a Soldier Pile Wall and Repair (TC) In Oakland at 0.1 Mile South of Carson Street Undercrossing, Install	Alameda	VAR110004	State-Managed	Signs and Replace w/ Overhead Signs	HSIP	HSNHPG-X001586	09/24/2015	(\$188,799)	
Alameda VAR110004 State-Managed Amador Valley Blvd, Update Mbgr Transition Railings HSIP HSNHPIG-X001593 09/21/2015 \$5,029,900 Alameda VAR110004 State-Managed Transition Railing (Site Group #1) (TC) HSIP HSNHPIG-X001595 09/10/2015 \$5,839,000 In Alameda County, on Interstate 580 at Benedict Drive Off Ramp, Alameda VAR110005 State-Managed Construct a Soldier Beam and Lagging Wall (TC) Alameda VAR110005 State-Managed Retaining Wall (TC) In San Leardro at 150th Ave Off Ramp at Pm 32.5, Construct Soldier Pile Retaining Wall (TC) On 1-580 in Ashland from 164th Ave Undercrossing, Construct a Soldier Pile Wall and Repair (TC) NHP NHPI-5801063 09/24/2015 (\$41,438) In Oakland at 0.1 Mile South of Carson Street Undercrossing, Install									
Alameda VAR110004 State-Managed Amador Valley Blvd, Update Mbgr Transition Railings HSIP HSNHPIG-X001593 09/21/2015 \$5,029,900 Alameda VAR110004 State-Managed Transition Railing (Site Group #1) (TC) HSIP HSNHPG-X001595 09/10/2015 \$5,839,000 In Alameda County, on Interstate 580 at Benedict Drive Off Ramp, Alameda VAR110005 State-Managed Construct a Soldier Beam and Lagging Wall (TC) Alameda VAR110005 State-Managed Retaining Wall (TC) In Sanchroad Toth Ave Off Ramp at Pm 32.5, Construct Soldier Pile Retaining Wall (TC) On 1-580 in Ashland from 164th Ave Offramp to 164th Ave UNdercrossing, Construct a Soldier Pile Wall and Repair (TC) In Oakland at 0.1 Mile South of Carson Street Undercrossing, Install	Alameda	VAR110004	State-Managed		NHP	NHPI-X001592	08/04/2015	\$1,744,100	
Alameda VAR110004 State-Managed Transition Railing (Site Group #1) (TC) HSIP HSNHPG-X001595 09/10/2015 \$5,839,000 In Alameda County, on Interstate 580 at Benedict Drive Off Ramp, Alameda VAR110005 State-Managed Construct a Soldier Beam and Lagging Wall (TC) Alameda VAR110005 State-Managed Retaining Wall (TC) In San Leandro at 150th Ave Off Ramp at Pm 32.5, Construct Soldier Pile Retaining Wall (TC) On 1-580 in Ashland from 164th Ave Undercrossing, Construct a Soldier Pile Wall and Repair (TC) NHP NHPI-5801063 09/24/2015 (\$517,231) On 2/24/2015 (\$41,438) In Oakland at 0.1 Mile South of Carson Street Undercrossing, Install									
Alameda VAR110004 State-Managed Transition Railing (Site Group #1) (TC) HSIP HSNHPG-X001595 09/10/2015 \$5,839,000 In Alameda County, on Interstate 580 at Benedict Drive Off Ramp, Construct a Soldier Beam and Lagging Wall (TC) In San Leandro at 150th Ave Off Ramp at Pm 32.5, Construct Soldier Pile Alameda VAR110005 State-Managed Retaining Wall (TC) In San Leandro at 150th Ave Off Ramp at Pm 32.5, Construct Soldier Pile Retaining Wall (TC) In San Leandro at 150th Ave Off Ramp at Pm 32.5, Construct Soldier Pile Retaining Wall (TC) In San Leandro at 150th Ave Off Ramp at Pm 32.5, Construct Soldier Pile Retaining Wall (TC) In San Leandro at 150th Ave Off Ramp at Pm 32.5, Construct Soldier Pile Retaining Wall (TC) In San Leandro at 150th Ave Off Ramp at Pm 32.5, Construct Soldier Pile Retaining Wall (TC) In San Leandro at 150th Ave Off Ramp at Pm 32.5, Construct Soldier Pile Retaining Wall (TC) In San Leandro at 150th Ave Off Ramp at Pm 32.5, Construct Soldier Pile Retaining Wall (TC) In San Leandro at 150th Ave Off Ramp at Pm 32.5, Construct Soldier Pile Retaining Wall (TC) In San Leandro at 150th Ave Off Ramp at Pm 32.5, Construct Soldier Pile Retaining Wall (TC) In San Leandro at 150th Ave Off Ramp at Pm 32.5, Construct Soldier Pile Retaining Wall (TC) In San Leandro at 150th Ave Off Ramp at Pm 32.5, Construct Soldier Pile Retaining Wall (TC) In San Leandro at 150th Ave Off Ramp at Pm 32.5, Construct Soldier Pile Retaining Wall (TC) In San Leandro at 150th Ave Off Ramp at Pm 32.5, Construct Soldier Pile Retaining Wall (TC) In San Leandro at 150th Ave Off Ramp at Pm 32.5, Construct Soldier Pile Retaining Wall (TC) In San Leandro at 150th Ave Off Ramp at Pm 32.5, Construct Soldier Pile Retaining Wall (TC) In San Leandro at 150th Ave Off Ramp at Pm 32.5, Construct Soldier Pile Retaining Wall (TC) In San Leandro at 150th Ave Off Ramp at Pm 32.5, Construct Soldier Pile Retaining Wall (TC) In San Leandro at 150th Ave Off Ramp at Pm 32.5, Construct Soldier Pile Retaining Wall (TC) In San Leandro at 150th Ave Off Ramp at	Alameda	VAR110004	State-Managed		HSIP	HSNHPIG-X001593	09/21/2015	\$5,029,900	
Alameda VAR110005 State-Managed County, on Interstate 580 at Benedict Drive Off Ramp, Construct a Soldier Beam and Lagging Wall (TC) IM NHPI-5801059 09/24/2015 (\$107,545) In San Leandro at 150th Ave Off Ramp at Pm 32.5, Construct Soldier Pile Retaining Wall (TC) NHP NHPI-5801060 09/24/2015 (\$517,231) On I-580 in Ashland from 164th Ave Offramp to 164th Ave Undercrossing, Construct a Soldier Pile Wall and Repair (TC) NHP NHPI-5801063 09/24/2015 (\$41,438) In Oakland at 0.1 Mile South of Carson Street Undercrossing, Install									
Alameda VAR110005 State-Managed Construct a Soldier Beam and Lagging Wall (TC) IM NHPI-5801059 09/24/2015 (\$107,545) In San Leandro at 150th Ave Off Ramp at Pm 32.5, Construct Soldier Pile Alameda VAR110005 State-Managed Retaining Wall (TC) NHP NHPI-5801060 09/24/2015 (\$517,231) On I-580 in Ashland from 164th Ave Offramp to 164th Ave In Oakland at 0.1 Mile South of Carson Street Undercrossing, Install (\$41,438)	Alameda	VAR110004	State-Managed		HSIP	HSNHPG-X001595	09/10/2015	\$5,839,000	
Alameda VAR110005 State-Managed Retaining Wall (TC) Alameda VAR110005 State-Managed Retaining Wall (TC) Alameda VAR110005 State-Managed VAR110005 State-Managed VAR110005 State-Managed Undercrossing, Construct a Soldier Pile Wall and Repair (TC) Alameda VAR110005 State-Managed Undercrossing, Construct a Soldier Pile Wall and Repair (TC) Alameda VAR110005 State-Managed Undercrossing, Construct a Soldier Pile Wall and Repair (TC) Alameda VAR110005 State-Managed Undercrossing, Construct a Soldier Pile Wall and Repair (TC) Alameda VAR110005 NHP NHPI-5801063 09/24/2015 (\$41,438) Alameda VAR110005 State-Managed Undercrossing, Construct a Soldier Pile Wall and Repair (TC) Alameda VAR110005 NHP NHPI-5801063 09/24/2015 (\$41,438)									
Alameda VAR110005 State-Managed Retaining Wall (TC) NHP NHPI-5801060 09/24/2015 (\$517,231) Alameda VAR110005 State-Managed Undercrossing, Construct a Soldier Pile Wall and Repair (TC) NHP NHPI-5801063 09/24/2015 (\$41,438) In Oakland at 0.1 Mile South of Carson Street Undercrossing, Install In Oakland at 0.1 Mile South of Carson Street Undercrossing, Install In Oakland at 0.1 Mile South of Carson Street Undercrossing, Install In Oakland at 0.1 Mile South of Carson Street Undercrossing, Install In Oakland at 0.1 Mile South of Carson Street Undercrossing, Install In Oakland at 0.1 Mile South of Carson Street Undercrossing, Install In Oakland at 0.1 Mile South of Carson Street Undercrossing, Install In Oakland at 0.1 Mile South of Carson Street Undercrossing, Install In Oakland at 0.1 Mile South of Carson Street Undercrossing, Install In Oakland at 0.1 Mile South of Carson Street Undercrossing, Install In Oakland at 0.1 Mile South of Carson Street Undercrossing, Install In Oakland at 0.1 Mile South of Carson Street Undercrossing, Install In Oakland at 0.1 Mile South of Carson Street Undercrossing, Install In Oakland at 0.1 Mile South of Carson Street Undercrossing, Install In Oakland at 0.1 Mile South of Carson Street Undercrossing, Install In Oakland at 0.1 Mile South of Carson Street Undercrossing, Install In Oakland at 0.1 Mile South of Carson Street Undercrossing, Install In Oakland at 0.1 Mile South	Alameda	VAR110005	State-Managed	Construct a Soldier Beam and Lagging Wall (TC)	IM	NHPI-5801059	09/24/2015	(\$107,545)	
Alameda VAR110005 State-Managed Undercrossing, Construct a Soldier Pile Wall and Repair (TC) NHP NHPI-5801063 09/24/2015 (\$41,438) In Oakland at 0.1 Mile South of Carson Street Undercrossing, Install									
Alameda VAR110005 State-Managed Undercrossing, Construct a Soldier Pile Wall and Repair (TC) NHP NHPI-5801063 09/24/2015 (\$41,438) In Oakland at 0.1 Mile South of Carson Street Undercrossing, Install	Alameda	VAR110005	State-Managed		NHP	NHPI-5801060	09/24/2015	(\$517,231)	
In Oakland at 0.1 Mile South of Carson Street Undercrossing, Install			_						
	Alameda	VAR110005	State-Managed		NHP	NHPI-5801063	09/24/2015	(\$41,438)	
Alameda VAR110005 State-Managed Soldier Beam Tie-Back Retaining Wall (TC) NHP NHP-P013026 09/24/2015 \$3,803,300									
	Alameda	VAR110005	State-Managed	Soldier Beam Tie-Back Retaining Wall (TC)	NHP	NHP-P013026	09/24/2015	\$3,803,300	

County	TIP ID/ EA	Agency	Project Name	Program	Federal Project ID	Oblig Date	Oblig Amount*	Funding Later than 2015
		0	In the City of Oakland at 0.1 North of Moraga Avenue Undercrossing,	amp			44.0.0.0.0.0	
Alameda	VAR110005	State-Managed	Install Tie-Back Retaining Wall (TC)	STP	STP-P013033	09/22/2015	(\$242,215)	
Alameda	VAR110042	State-Managed	In Alameda and Contra Costa Counties at Various Locations., Construct ADA Compliant Curb Ramps (TC)	NHS	NHP-000C384	08/11/2015	\$888,200	
Alameda	VAR110042	State-Managed	In Oakland on I-880 from 0.3 Mi S/O 7th Street to 0.4 Mi S/O West Grand Avenue, Storm Water Mitigation (TC)	IM	NHPI-8801071	09/24/2015	\$2,047,022	
			In the City of Alameda at the San Leandro Bay Bridge and San Leandro			, ,		
Alameda	VAR110044	State-Managed	Bike Bridge, Rehabilitate Bridge (TC)	NHP	BRNHP-P061005	09/22/2015	\$4,555,100	
		8	Near Alameda at Posey-Webster Tubes, Bridge #330106 L/R,			, , , , , , , , , , , , , , , , , , , ,	, , , , , , , , , , , ,	
Alameda	VAR110044	State-Managed	Rehabilitate Bridges (TC)	NHP	NHP-P260005	09/08/2015	\$2,637,100	
		Ŭ	Rts. 24, 580, 680, 880 and 980 at Various Locations., Rehabilitate Bridge			<i>'</i> '		
Alameda	VAR110044	State-Managed	Decks (TC)	NHP	BHNHP-X001603	09/24/2015	\$3,533,000	
Alameda	ALA150029	UC Berkeley	UC Berkeley Parking Price Auction Study	VPPP	VPPL-6073030	09/10/2015	\$169,185	
		·	University of California, Berkeley Technology Transfer Center, Local			, ,		
Alameda	0415000294L	UC Berkeley	Technical Assistance Program	OTHER FEDERAL	LTAP-6073028	05/01/2015	\$99,863	
Alameda	04928229L	Union City	Various Locations, Seismic Retrofit	BRIDGE	STPLZ-5354008	02/02/2015	(\$71,999)	
			Union City Blvd- from Smith St. to 600' South of Alvarado Blvd.,			, ,		
Alameda	ALA110028	Union City	Widening to Allow Bicycle Lanes and Related Improvements	CMAQ	CML-5354030	01/06/2015	(\$14,729)	
Alameda	ALA110112	Union City	Alvarado-Niles Rd Pedestrian Safety Imps.	HSIP	HSIPL-5354035	03/26/2015	\$195,822	
Alameda	ALA110131	Union City	Traffic Signal Safety Improvements (HSIP6-04-026)	HSIP	HSIPL-5354038	01/06/2015	\$99,103	
Contra Costa	CC-130019	Antioch	Antioch Ninth Street Preservation	STP	STPL-5038023	04/03/2015	(\$39,054)	
			In Brentwood on Sellers Ave, San Creek Road, and O'Hare Ave, Roadway					
Contra Costa	CC-110009	Brentwood	Rehabilitation and Curb Ramp Upgrade	STP	STPL-5300009	11/21/2014	(\$1,301)	
			American Ave at Heritage High School Parking Lot and Grant Street Near					
Contra Costa	CC-110052	Brentwood	Adams Ln, Traffic Signal, Sidewalk , and ADA Upgrades	CMAQ	CML-5300010	11/21/2014	(\$39,017)	
Contra Costa	CC-130018	Brentwood	Balfour Road Preservation	STP	STPL-5300012	03/26/2015	\$290,000	
			CC Co in Antioch/Pittsburg on Rte 4 Fr .4 Mi West to .6 Mi East					
Contra Costa	CC-030028	CCTA	Somersville Rd UC, Widen Roadway & Reconstruct Interchange	NHP	NH-P004138	11/21/2014	(\$10,388,762)	
Contra Costa	CC-070035	CCTA	Reconstruct I-80/San Pablo Dam Rd Interchange	ATP-REG	ATPL-6072019	07/06/2015	\$2,000,000	\$2,000,000
Contra Costa	CC-150013	CCTA	SR 4 Integrated Corridor Management	OTHER FEDERAL	ITSL-6072022	09/02/2015	\$200,000	
Contra Costa	CC-090067	Concord	Monument Corridor Pedestrian and Bikeway Network	RIP-TE	RPSTPLE-5135046	04/09/2015	(\$13,854)	
Contra Costa	CC-130006	Concord	Concord BART Station Bike/Ped Access Improvements	RIP	RPSTPL-5135052	06/11/2015	\$166,000	
Contra Costa	CC-130011	Concord	Detroit Avenue Bicycle and Pedestrian Improvements	RIP	CML-5135050	04/15/2015	\$849,503	
Contra Costa	CC-130011	Concord	Detroit Avenue Bicycle and Pedestrian Improvements	CMAQ	CML-5135050	04/15/2015	\$766,036	
			28C-0034, 28C-0116, 28C-0189-L, 28C-0189-R, 28C-0427, 28C-0436,					
Contra Costa	VAR110045	Concord	Bridge Preventive Maintenance Program	BRIDGE	BPMP-5135048	03/26/2015	\$682,724	
Contra Costa	CC-110024		Marsh Creek Road Safety Improvements - Deer Valley	HRRR	HRRRL-5928095	04/01/2015	\$1,370,000	
Contra Costa	CC-110025	Contra Costa County	Marsh Creek Road Safety Improvements - Russelmann	HRRR	HSIPHR3L-5928096	11/12/2014	(\$9,304)	
			Alhambra Valley Rd: 225 Ft W/O Alhambra Valley, Realign and Widen					
Contra Costa	CC-110028	Contra Costa County		HSIP	HRRRL-5928098	09/24/2015	\$1,510,000	
Contra Costa	CC-110067	Contra Costa County	BRIDGE 28C0024, Orwood Road Bridge Replacement	BRIDGE	BRLO-5928045	02/26/2015	\$8,372,700	\$6,034,000
Contra Costa	CC-110072		Byron Highway Bridge Replacement Project	BRIDGE	BRLS-5928104	06/04/2015	\$331,988	
Contra Costa	CC-110078			SRTS	SRTSL-5928112	11/12/2014	\$23,685	
Contra Costa	CC-130004	Contra Costa County	Contra Costa County Various Streets & Road Preserv	STP	STPL-5928120	03/12/2015	\$1,941,000	
Contra Costa	VAR110045	Contra Costa County	San Pablo Ave Bridge @ Rodeo Creek, 28C0071, Bridge Replacement	NHP	BRLS-5928067	04/30/2015	\$310,866	
Contra Costa	VAR110045	Contra Costa County	Jail Access Rd over Marsh Crk Deten. Facility, Bridge Replacement, 28C-0226 (TC)	BRIDGE	BRLO-5928068	05/29/2015	(\$64,796)	
Contra Costa	VAR110045	·	Marsh Creek Rd, Approx. 1.8 mi E of Morgan Territory Rd, Replace Existing Bridge (28C0141)	BRIDGE	BRLS-5928107	09/24/2015	\$177,060	
Goiltí a Gosta	VIIIIIIIII	contra dosta dounty	Two Bridges (28C-0143 and (28C-0145) on Marsh Creek Road over	DIGDGE	DIGIO 3720107	07/21/2013	Ψ177,000	
Contra Costa	VAR110045	Contra Costa County	Marsh Creek, Bridge Replacement	BRIDGE	BRLS-5928125	03/26/2015	\$921,154	
Contra Costa	VARTIUUTS	Contra Costa Coulity	Iron Horse Trail Pleasanton BART to Santa Rita Rd., Bike & Pedestrian	DIVIDGE	DIVEO-23770177	03/20/2013	\$741,134	
Contra Costa	ALA110011	EBPRD	Trail	TIGERII	TGR2DGL-6075018	07/16/2015	\$640,087	

			DEE 1. FIIWA LOCALLI AND STATE-MANAGEDT K	1	·			Funding Later
County	TIP ID/ EA	Agency	Project Name	Program	Federal Project ID	Oblig Date	Oblig Amount*	than 2015
Contra Costa	CC-070020	EBPRD	Carquinez Scenic Drive, SF Bay Trail Segment	TIGERII	HPLUL-6075017	07/15/2015	(\$785,265)	
Contra Costa	CC-130049	EBPRD	Breuner Marsh Restoration and Public Access	STP	STPHPL-6075020	07/01/2015	\$1,000,000	
Contra Costa	CC-130049	EBPRD	Breuner Marsh Restoration and Public Access	EARMARK - HPP	STPHPL-6075020	07/01/2015	\$120,831	,
Contra Costa	CC-110041	El Cerrito	Fairmount-Ashbury Intersection Safety Improvements	HSIP	HSIPL-5239012	05/07/2015	\$31,114	
Contra Costa	CC-130010	Lafayette	Happy Valley Rd. Walkway SRTS Improvements	CMAQ	CML-5404026	03/26/2015	\$100,000	,
Contra Costa	CC-070085	Martinez	Martinez - Marina Vista Streetscape	RIP-TE	ESPL-5024024	06/11/2015	(\$36,579)	
			19 Locations Along SR242 and SR4, Buy/Install/Repair Metering and			•		
Contra Costa	REG090003	MTC-SAFE	TOS Equipment	STP	STPL-6160022	01/08/2015	(\$1)	
Contra Costa	CC-130031	Oakley	Oakley Various Streets and Roads Preservation	STP	STPL-5477006	03/06/2015	\$1,031,000	
Contra Costa	CC-130036	Orinda	Orinda SRTS Sidewalk Project	CMAQ	CML-5444016	03/27/2015	\$100,000	
Contra Costa	CC-130042	Orinda	Ivy Drive Pavement Rehabilitation	STP	STPL-5444015	03/26/2015	\$552,000	
Contra Costa	CC-130015	Pinole	Pinole - San Pablo Avenue Preservation	STP	STPL-5126013	03/26/2015	\$453,000	
Contra Costa	CC-070084	Pittsburg	Bailey Road Transit Access Improvements	RIP-TE	RPSTPLE-5127021	06/11/2015	(\$45,271)	
Contra Costa	CC-130016	Pittsburg	Pittsburg - Railroad Avenue Preservation	STP	STPL-5127028	04/03/2015	\$299,000	
Contra Costa	CC-130017	Pittsburg	Pittsburg School Area Safety Improvements	CMAQ	CML-5127030	03/26/2015	\$203,000	
Contra Costa	CC-110039	Pleasant Hill	Contra Costa Bl/Golf Club Rd Intersection Upgrade	HSIP	HSIPL-5375026	02/10/2015	\$550,000	
Contra Costa	CC-110039	Pleasant Hill	Contra Costa Bl/Golf Club Rd Intersection Upgrade	HSIP	HSIPL-5375026	02/03/2015	\$100,000	
Contra Costa	CC-110051	Pleasant Hill	In City of Pleasant Hill Lisa Lane North Side, Install New Sidewalk	CMAQ	SRTSL-5375019	05/29/2015	\$35,228	
			Taylor Blvd @ Grayson Creek; 0.2 Mile West of Contra Costa Blvd,			, ,		
Contra Costa	VAR991007	Pleasant Hill	Replace Bridge Barrier Rails with New Guardrails	BRIDGE	STPL-5375023	01/06/2015	(\$11,726)	
Contra Costa	CC-130026	Richmond	Richmond Local Streets and Roads Preservation	STP	STPL-5137047	03/26/2015	\$3,030,000	
			Rumrill Blvd over San Pablo Creek @ Brookside, Replace Bridge No. 28C-			, ,		
Contra Costa	VAR991007	San Pablo	0325	BRIDGE	BRLS-5303003	06/19/2015	(\$10,582)	
Contra Costa	CC-110008	San Ramon	Alcosta Blvd; San Ramon BlvdFircrest Lane, Resurfacing	STP	STPL-5437024	07/09/2015	\$825,307	
			Contra Costa Co. Non Interstate Various Locations, Preliminary			, ,	,	
Contra Costa	04061P013S	State-Managed	Engineering	ER	ER-4309005	05/13/2015	(\$10)	
			Contra Costa, I-680 from Dublin to Walnut Creek, Pavement				(, ,)	
Contra Costa	MTC050009	State-Managed	Rehab/Southbound HOV Extension (TC)	IM	IM-6801067	07/31/2015	(\$3,572,898)	
00			CC Rt 4 PM 10.7 and Nap Rt 29 PM 9.1, Install Weigh-In-Motion System			0.70=7=0=0	(40,012,010)	
Contra Costa	VAR110001	State-Managed	(TC)	NHP	NHP-000C406	09/24/2015	\$2,352,500	
000000	,,,,,,,,,,,,,,,,,,,,,,,,,,,,,,,,,,,,,,,	0 00000 1 00000	Contra Costa County at Various Locations, Replace the Overhead Sign	1.1.1.2		0.7 = 17 = 0.20	+= /	
Contra Costa	VAR110003	State-Managed	Panels (TC)	NHP	NHP-X013029	09/10/2015	\$4,530,805	
			In Contra Costa County on Route 680 at Various Locations., Upgrade			, . ,	, , , , , , , , , , , , , , , , , , , ,	
Contra Costa	VAR110004	State-Managed	Existing Mbgr Transition Railings.	HSIP	ACHSNHPIG-6801075	09/08/2015	\$614,200	
Gomma Gooda	VIII(110001		In Contra Costa County, in Lafayette, at 0.6 miles from Happy Valley		110110111111111111111111111111111111111	05/00/2010	ψ011)200	
Contra Costa	VAR110005	State-Managed	Road., Construct a Tie-Back Wall.(TC)	NHP	NHP-P024033	09/24/2015	\$5,075,978	
30110101010101	,,,,,,,,,,,,,,,,,,,,,,,,,,,,,,,,,,,,,,,		Pastori Ave. between SFD Blvd. & Center, Sidewalk, Pathway			**/= */=**	40,010,110	
Marin	MRN070014	Fairfax	Improvements	EARMARK-NMTP	NMTPL-5277022	05/29/2015	\$89,204	
Marin	MRN110017	Fairfax	Bridge No. 27C0008, Meadow Way over San Anselmo Cr	BRIDGE	BRLO-5277025	06/04/2015	\$663,532	
7744777		1 411 1411	Marin Rd & Spruce Rd over Fairfax Cr; Canyon Rd over San Anselmo Cr,	Bittb GE	BILLO 0277 020	00/01/2010	\$000,00 2	
Marin	VAR110045	Fairfax	Bridge Preventive Maintenance	BRIDGE	BPMP-5277026	09/10/2015	\$61,599	
			Creek Road over Fairfax Creek in the Town of Fairfax, Marin County,			,,=010	Ψ01,077	
Marin	VAR110045	Fairfax	Seismic Retrofit (TC)	BRIDGE	STPLZ-5277027	09/10/2015	\$95,000	
Marin	VAR110045 VAR110045	Fairfax	Azalea Ave Bridge in Town of Fairfax, Bridge Replacement (TC)	BRIDGE	BRLO-5277028	08/25/2015	\$15,000	
Marin	MRN070015	Larkspur	Larkspur - Non-motorized Transpo. Pilot Program	CMAQ	NMTPL-5166018	06/11/2015	\$85,000	
Marin	MRN070015	Larkspur	Larkspur - Non-motorized Transpo. Pilot Program	EARMARK-NMTP	NMTPL-5166018	06/11/2015	\$182,000	
Marin	MRN110024	Larkspur	Bridge No. 27C0150, Alexander Ave	BRIDGE	STPLZ-5166004	08/27/2015	\$75,810	
Marin	VAR11045	Larkspur	Bon Air Bridge rehabilitation, Rehab. Bridge Piles & Structure	BRIDGE	BHLS-5166015	08/13/2015	\$1,458,400	
		Zuriopur	Paradise Drive MP 6.31 in Marin County Near Town of Tiburon, Slide	2.0202	_1120 0100010	25/10/2010	\$1,100,100	
Marin	0412000242L	Marin County	Repair	ER	ER-20D0002	03/25/2015	\$374,659	
Pidilli	31120002120	- and obtaining	Muirwood Road, MP 0.49 in Marin county, Install CIDH Wall at Downhill	DIV.	ER EUDUUL	03/23/2013	Ψ37-1,037	
Marin	0412000243L	Marin County	Side.	ER	ER-20D0003	03/27/2015	\$342,017	
Marin	MRN110011	Marin County	Marin County Guard Rail HSIP Project	HSIP	HSIPL-5927060	05/22/2015	\$26.100	
Marin	MRN110011 MRN110035	Marin County	Mountain View Rd Bridge Replacement - 27C0154	BRIDGE	BRLO-5927094	09/01/2015	\$175,600	\$918,400
Marin	MRN130010	Marin County	Donahue Street Road Rehabilitation Project	STP	STPL-5927106	03/26/2015	\$108,000	\$710,400
Ividiiii	MINIMINIO	Mai III County	Donaniae 30 cet rodu rendonitation Froject	317	31FL-374/100	03/40/4013	\$100,000	

County	TIP ID/ EA	Agency	Project Name	Program	Federal Project ID	Oblig Date	Oblig Amount*	Funding Later
Marin	MRN130014	Marin County	Mill Valley-Sausalito Pathway Preservation	STP	STPL-5927107	04/16/2015	\$205,000	than 2015
1744111	111111111111111111111111111111111111111				0112 0727 107	01/10/2010	\$200,000	
Marin	VAR110045	Marin County	Arroyo Nicasio Bridge on Nicasio Valley Road, Bridge Replacement	BRIDGE	BRLS-5927097	09/01/2015	\$115,356	
			Bus Stop on Donahue St. Marin City, Marin Co, Bus Shelter, Lighting,					
Marin	MRN050030	MCTD	Landscape	STP	RPSTPLE-5927049	04/15/2015	(\$21,652)	
Marin	MRN110050	Mill Valley	Camino Alto South End Bike Lanes	HSIP	HSIPL-5113018	12/30/2014	\$63,500	
Marin	MRN110019	Novato	Bridge No. 27c0021, Grant Ave over Novato Creek	BRIDGE	BHLS-5361023	07/14/2015	\$177,060	
M. J.	WAD11004F	Daga	Glenwood Ave over Ross Creek in Town of Ross, Bridge Scour Repair	DDIDCE	DDI C 517(014	06/24/2015	¢44.265	
Marin	VAR110045	Ross	and Counter-Measure Center-Sycamore Ave Bridge over San Anselmo Creek in the Town of	BRIDGE	BRLS-5176014	06/24/2015	\$44,265	
Marin	MRN110032	San Anselmo	San Anselmo, Bridge Replacement	NHP	BRLS-5159019	12/04/2014	\$123,942	
Marin	MRN130013	San Anselmo	Sunny Hill Ridge and Red Hill Trails	STP	STPL-5159021	11/06/2014	\$40,000	
Pidilii	14111130013	odii riiiseiiiio	Nokomis Ave Bridge over San Anselmo Cr in the Town of San Anselmo,	511	811 E 81370E1	11/00/2011	Ψ10,000	
Marin	VAR110045	San Anselmo	Bridge Replacement (TC)	BRIDGE	BRLO-5159017	12/04/2014	\$670,000	
Marin	VAR110045	San Anselmo	Madrone Ave Bridge over San Anselmo Creek, Bridge Replacement	BRIDGE	BRLS-5159018	12/04/2014	\$587,839	
Marin	MRN070009	San Rafael	San Rafael - Non-motorized Transport Pilot Program	EARMARK-NMTP	NMTPL-5043023	02/19/2015	\$405,000	
Marin	MRN130004	San Rafael	San Rafael Various Streets and Roads Preservation	STP	STPL-5043035	11/12/2014	\$37,000	
Marin	MRN130004	San Rafael	San Rafael Various Streets and Roads Preservation	STP	STPL-5043035	06/04/2015	\$420,000	
Marin	MRN130005	San Rafael	San Rafael Transit Center Pedestrian Access Imps.	CMAQ	CML-5043036	07/24/2015	\$1,900,000	
			In Marin County, Various Routes, Various Locations, Emergency Relief					
Marin	040113E041S	State-Managed	Storm Damage Repair	ER	ER-19DW001	07/31/2015	(\$1,123,671)	
Marin	04061P041S	State-Managed	Marin Co. Non Interstate Var. Locations, Preliminary Engineering	ER	ER-4330005	03/12/2015	\$382,741	
M. d.	044654046	Ctata Managad	Near Stinson Beach From 2.2 Mile North of Calle Del Arroyo to Bolinas	CTD	CTD D001554	12/22/2014	(AEO 076)	
Marin	044S5404S	State-Managed	Road, Rock Slope Protection/Replace Culverts (TC)	STP	STP-P001554	12/23/2014	(\$50,876)	
Marin	MRN050034	State-Managed	MRN & SON Counties on US 101, San Antonio Curve Correction (TC)	NHP	ACNHP-NHP-Q101261	09/24/2015	\$61,905,490	
			Near Stinson Beach at 0.3 Mile North of Dipsea Trail, Storm Damage					
Marin	VAR110005	State-Managed	Repair (TC)	STP	STP-P001589	09/24/2015	\$2,964,300	
		0	Near Greenbrae @ Sir Francis Drake Blvd O/C and at Bellam Blvd U/C,					
Marin	VAR110044	State-Managed	Upgrade Bridge Rail	IM	NHPIG-5802367	09/22/2015	\$2,417,500	
Marin	VAR110044	State-Managed	Near Bloomfield, at Estero Americano Bridge # 27-0028, Replace Bridge (TC)	BRIDGE	ACSTP-P001605	09/08/2015	\$1,800,000	
Mailli	VAK110044	State-Manageu		DKIDGE	ACS1F-P001005	09/06/2013	\$1,000,000	
Marin	MRN050034	TAM	SR101 Marin Sonoma Narrows, Safety-LU Demo HOV Lanes in Marin	EARMARK - HPP	DEMO06L-6406005	06/25/2015	(\$3)	
Marin	MRN070017	TAM	TAM - Non-motorized Transportation Pilot Program	EARMARK	NMTPL-6406015	07/01/2015	\$60,000	
Marin	MRN110039	TAM	Local PDA Planning - Marin	STP	RSTPL-6406014	11/06/2014	\$750,000	
Marin	MRN150004	TAM	TAM - Car Share Canal	CMAQ	CML-6406016	04/16/2015	\$125,000	
Napa	NAP110034	Calistoga	Berry Street Bridge Replacement Project (21C0115)	BRIDGE	BRLO-5061007	12/30/2014	\$205,390	
Napa	04928168L	Napa (City)	First St Bridge @ Napa Crk (Br # 21C-0096), Bridge Replacement	BRIDGE	BRLO-5042012	04/15/2015	\$23,346	
Napa	NAP110020	Napa (City)	Trancas Street Bridge Scour Repair	BRIDGE	BHLS-5042042	06/24/2015	(\$49,270)	
Napa	VAR991007	Napa (City)	First St Over Napa River Bridge 21C-0095 ., Bridge Replacement	BRIDGE	BRLS-5042038	10/29/2014	(\$314,005)	
Napa	NAP110021	Napa County	Oakville Crossroad Bridge Replacement	BRIDGE	BRLO-5921010	06/02/2015	\$3,385,930	
Napa	NAP110014	NCTPA	Napa Valley Vine Trail Design and Construction	ATP-ST	CML-6429008	05/01/2015	\$3,600,000	
Nama	0415000062S	State-Managed	In Napa County, Near Napa at Cuttings Wharf Road, Emergency Relief -	ER	ER-25E0001	09/24/2015	\$180,000	
Napa	04130000023	State-Managed	Earthquake Damage In Napa Co, in Napa, from Imola Avenue to First Street, Emergency Relief		ER-25E0001	09/44/2015	\$180,000	
Napa	0415000069S	State-Managed	- Earthquake Damage	ER	ER-25E2001	09/22/2015	\$1,298,000	
тара	01100000000	oute managed	In Napa Co, In & Near Napa, at Napa River Bridge OH & Imola Avenue,	LIK	DIC EGHEOUT	07/22/2013	Ψ1,270,000	
Napa	0415000070S	State-Managed	Emergency Relief - Earthquake Damage	ER	ER-25E1001	09/22/2015	\$3,374,000	
Тари	3.120000703	- Indiagou	In Napa Co, at Wooden Valley, at 0.3 Mi N of Wild Horse Valley Rd,	==:	D.: 20H1001	0,, 22, 2010	45,57 1,000	
Napa	0415000073S	State-Managed	Emergency Relief - Earthquake Damage	ER	ER-25E3001	12/29/2014	(\$625,000)	
			Napa County, Various Locations, Various Postmiles, Emergency Relief-				(12-2/200)	
Napa	0415000114S	State-Managed	Napa Eq Damage Repair	ER	ER-25E6001	03/27/2015	\$36,694	
Napa	NAP010008	State-Managed	SR 12 (Jamieson Canyon Road) Widening	STP	HPLUL-6204065	06/24/2015	(\$2,992)	

Neps									Funding Later
Naja Michigorosis State Managed Rubberroof Red Mer (T.O. Naja	County	TIP ID/ EA	Agency	Project Name	Program	Federal Project ID	Oblig Date	Oblig Amount*	than 2015
Nagua VAR110003 State Managed In/Near St. Helma from Nee Inne to 9.1 mile South of Suphur Creek Helma from Nee Inne to 9.1 mile South of Suphur Creek Helma from Nee Inne to 9.1 mile South of Suphur Creek Helma from Nee Inne to 9.1 mile South of Suphur Creek Helma from Nee Inne to 9.1 mile South of Suphur Creek Helma from Nee Inne to 9.1 mile South of Suphur Creek Helma from Nee Inne to 9.1 mile South of Suphur Creek Helma from Nee Inne to 9.1 mile South of Suphur Creek Helma from Nee Inne to 9.1 mile South of Suphur Creek Helma from Nee Inne to 9.1 mile South of Suphur Creek Helma from Nee Inne to 9.1 mile South of Suphur Creek Helma from Nee Inne to 9.1 mile South of Suphur Creek Helma from Nee Inne to 9.1 mile South of Suphur Creek Helma from Nee Inne to 9.1 mile South of Suphur Creek Helma from Nee Inne to 9.1 mile Suphur Creek Helma from Nee Inne to 9.1 mile Suphur Creek Helma from Nee Inne to 9.1 mile Suphur Creek Helma from Nee Inne to 9.1 mile Suphur Creek Helma from Nee Inne to 9.1 mile Suphur Creek Helma from Nee Inne to 9.2 mile Suphu				In Napa from Trancas Street to Route 128, Cold Plan and Overlay with					
Naja	Napa	REG090058	State-Managed		STP	STP-P121024	01/23/2015	(\$877,950)	
Naga				In/Near St. Helena from Mee lane to 0.1 mile South of Sulphur Creek					
Naps	Napa	VAR110003	State-Managed	Bridge, Left Turn Channelization and Pavement Rehab (TC)	BRIDGE	STP-P029114	09/24/2015	\$889,100	
Nages				Near Spanish Flat, at Capell Creek Bridge, Install Slope Indicators and					
Napa	Napa	VAR110005	State-Managed	Drainage (TC)	BRIDGE	STP-P128055	09/24/2015	\$1,000,945	
Raginal Ragi				On SR 29 about 6 Miles North of the City of Calistoga at Troutdale Creek					
Reginal RicCo00065 BAAQMD Climate Initiatives Program Public Education CMAQ CML-6084168 CT/20/2015 \$1,284,000	Napa	VAR110044	State-Managed		BRIDGE	STP-P029117	09/24/2015	\$7,337,800	
Regional REG090065 BAAQMD Climate Initiatives Program Public Iducation CMAQ CML-60841164 12/01/2014 \$490,000 Regional Regi									
Regional Regional Regional Regional Bloyde Sharing Program									
Regional REG090038 MTC Regional Planning Activities and PPM - MTC Septian REG090003 Regional REG090003 MTC Regional REG090003 REG090003 REG090003 State-Managed Freeway Performance Initiative (PPI) CMAQ CML-6204116 08/20/2015 \$27,0000 Regional REG090003 State-Managed Freeway Performance Initiative (PPI) CMAQ CML-6204116 08/20/2015 \$27,0000 Regional REG090003 State-Managed Freeway Performance Initiative (PPI) CMAQ CML-6204116 08/20/2015 \$27,0000 Regional REG090003 State-Managed Freeway Performance Initiative (PPI) CMAQ CML-6204121 08/20/2015 \$27,0000 Regional REG090003 State-Managed Freeway Performance Initiative (PPI) CMAQ CML-6204121 08/20/2015 \$27,0000 Regional REG090007 STATE STA									
Regional REG090046 MTC Regional Arterial Operations & Signal Timing Prog STP STPL-604193 0.5707/2015 \$2,500.000									
Regional REG090003 State-Managed Freeway Performance Initiative (PP)									
Regional Regional Steel-Managed Freeway Performance Initiative (FP) CMAQ CML-6204121 05/01/2015 \$170,000 San Francisco SF-070027 SFCTA Yerba Buena Island (YBI) Ramp Improvements BRIDGE STPLL-6272024 05/21/2015 \$53,511,650 San Francisco SF-070027 SFCTA Yerba Buena Island (YBI) Ramp Improvements BRIDGE STPLL-6272020 05/27/2015 \$55,311,650 San Francisco SF-070027 SFCTA Yerba Buena Island (YBI) Ramp Improvements BRIDGE STPLL-6272020 05/27/2015 \$55,311,650 San Francisco SF-070027 SFCTA Yerba Buena Island (YBI) Ramp Improvements BRIDGE STPLL-6272020 05/07/2015 \$52,424 \$52,500 San Francisco SF-070027 SFCTA Yerba Buena Island (YBI) Ramp Improvements BRIDGE STPLL-6272031 05/07/2015 \$23,2313 \$52,520 San Francisco SF-070027 SFCTA Yerba Buena Island (YBI) Ramp Improvements BRIDGE STPLL-6272032 05/07/2015 \$23,2313 S52,520 San Francisco SF-070027 SFCTA Yerba Buena Island (YBI) Ramp Improvements BRIDGE STPLL-6272032 05/07/2015 \$25,2313 S52,520 San Francisco SF-070027 SFCTA Yerba Buena Island (YBI) Ramp Improvements BRIDGE STPLL-6272032 05/07/2015 \$25,020 S2/07/2015 SSCTA Yerba Buena Island (YBI) Ramp Improvements BRIDGE STPLL-6272032 05/07/2015 \$25,020 S2/07/2015 SSCTA Yerba Buena Island (YBI) Ramp Improvements BRIDGE STPLL-6272032 05/07/2015 \$30,000 SSN Francisco SF-100015 SFDPW Various Locations, Education and Outreach SFDPW SFDP									
Sen Francisco SF-070027 SFCTA Verba Buena Island (VBI) Ramp Improvements BRIDGE STPL-6-272026 05/22/2015 S88.523 S88.									
San Francisco SF-070027 SFCTA Yerba Buena Island (YB) Ramp Improvements BRIDGE SFIL2-6272026 05,077/2015 \$5,311,650 San Francisco SF-070027 SFCTA Yerba Buena Island (YB) Ramp Improvements BRIDGE SFIL2-6272038 05,077/2015 \$5,424 ST-070027 SFCTA Yerba Buena Island (YB) Ramp Improvements BRIDGE SFIL2-6272030 05,077/2015 \$5,424 ST-070027 SFCTA Yerba Buena Island (YB) Ramp Improvements BRIDGE SFIL2-6272031 05,077/2015 \$23,313 \$23.513								. ,	
San Francisco SF-070027 SFCTA Yerba Buena Island (VBI) Ramp Improvements BRIDGE STPLE-6272028 0.5/22/2015 \$163,633 \$165 San Francisco SF-070027 SFCTA Yerba Buena Island (VBI) Ramp Improvements BRIDGE STPLE-6272031 0.5/07/2015 \$52,421 \$35 San Francisco SF-070027 SFCTA Yerba Buena Island (VBI) Ramp Improvements BRIDGE STPLE-6272031 0.5/07/2015 \$22,311 \$22 San Francisco SF-070027 SFCTA Yerba Buena Island (VBI) Ramp Improvements BRIDGE STPLE-6272031 0.5/07/2015 \$22,311 \$22 San Francisco SF-070027 SFCTA Yerba Buena Island (VBI) Ramp Improvements BRIDGE STPLE-6272031 0.5/07/2015 \$25,620 \$22 San Francisco SF-10012 SFCTA San Francisco Travel Smart Rewards Pilot Program YPPP VPPI-6272043 0.9/10/2015 \$508,000 San Francisco SF-10015 SFDPW Various Locations, Education and Outroach CMAQ CML-6447004 0.9/08/2015 \$511,620 San Francisco SF-10004 SFDPW Various Locations, Education and Outroach CMAQ CML-6447004 0.9/08/2015 \$11,413.382 San Francisco SF-10004 SFDPW Rebabilitation NHP STPLE-5934090 0.1/22/2015 \$11,413.382 San Francisco SF-10004 SFDPW SF-1008 ISBN Part Part Part Part Part Part Part Part									\$88,523
San Francisco SF-070027 SFCTA Yerba Buena Island (YBI) Ramp Improvements BRIDGE STPLZ-6272030 05/07/2015 \$52,3313 \$52.50 San Francisco SF-070027 SFCTA Yerba Buena Island (YBI) Ramp Improvements BRIDGE STPLZ-6272031 05/07/2015 \$52,5313 \$52.50 San Francisco SF-150012 SFCTA Yerba Buena Island (YBI) Ramp Improvements BRIDGE STPLZ-6272032 05/07/2015 \$50,5000 \$52.50 \$52.50 SFCTA Yerba Buena Island (YBI) Ramp Improvements BRIDGE STPLZ-6272033 05/07/2015 \$50,5000 \$52.50 \$52.									* 1.50.500
San Francisco SP-070027 SFCTA Yerba Buena Island (YBI) Ramp Improvements BRIDGE SPIL-62772031 5)07/2015 \$23,313 \$22 \$23 \$2									\$163,633
San Francisco SP-10012 SFCTA Sen Francisco SP-150012 SFCTA San Francisco SP-150012 SFCTA San Francisco SP-150012 SFCTA San Francisco SP-150012 SFCTA San Francisco SP-150015 SS00,000 SS00,000 SFDPW STDPW SFDPW SFDPW SFDPW SFDPW SFDPW SFDPW SFDPW STDPW SFDPW									\$5,424
San Francisco SF-150112 SPCTA San Francisco SF-110015 SPDPW Various Locations, Education and Outreach CMAQ CML-6447004 01/08/2015 (S11,620)									\$23,313
San Francisco SF-10015 SFDPH Various Locations, Education and Outreach CMQ CML-6447004 01/08/2015 (\$11,620)									\$26,520
San Francisco SF-010004 SFDPW Rehabilitation Fourth St Bridge (China Basin) Br no 34c-0027, Seismic Retrofit & HBRR NHP STPLZ-5934080 01/22/2015 \$11,413,382 \$15,857.000 \$11,413,382 \$15,857.000 \$11,413,382 \$11,413,413,413,413,413,413,413,413,413,4									
San Francisco SF-010004 SFDPW Rehabilitation SFDPW Rehabilitation SFDPW SF-PW Sen Francisco SF-010014 SFDPW SF-PW SF-Stoat Blvd. Pedestrian Safety Improvements HSIP HSIPL-5934167 11/26/2014 \$355,200 San Francisco SF-110046 SFDPW SF-Stoat Blvd. Pedestrian Safety Improvements HSIP HSIPL-5934167 11/26/2014 \$355,200 SFDPW SF-Stoat Blvd. Pedestrian Safety Improvements HSIP HSIPL-5934167 11/26/2014 \$355,200 SFDPW SF-Broadway Chinatown Complete Streets SFDPW SPDPW SPDPW SF-Broadway Chinatown Complete Streets SFDPW SPDPW	San Francisco	SF-110015	SEDPH			CML-644/004	01/08/2015	(\$11,620)	
San Francisco SF-090004 SEDPW Harney Way in San Francisco, Roadway Widening STP DEMO091.5934155 03/12/2015 \$475,000 \$536 For Part Section Sect		GT 040004	CDDDIA			OMP1 T #00 1000	04 /00 /004 #	*** *** ***	
San Francisco SF-110046 SFDPW SF- Sloat Blvd. Pedestrian Safety Improvements HSIP HSIPL-5934167 11/26/2014 \$359.200 San Francisco SF-130012 SFDPW SF- Longfellow ES Safe Routes to School CMAQ CML-5934172 03/06/2015 \$474.329 San Francisco SF-130013 SFDPW SF- Broadway Chinatown Complete Streets STP STPL-5934174 03/27/2015 \$3.20,545 San Francisco SF-130014 SFDPW SF- Broadway Chinatown Complete Streets STP STPL-5934174 03/27/2015 \$3.20,545 San Francisco SF-150001 SFDPW SF- Broadway Chinatown Complete Streets STP STPL-5934174 03/27/2015 \$3.20,6545 San Francisco SF-150001 SFDPW SF- Broadway Chinatown Complete Streets STP STPL-5934174 03/27/2015 \$3.20,6545 San Francisco SF-050019 SFMTA Shared Lane Pavement Marking RIP-TE RPSTPLE-5934123 06/19/2015 \$10,5349 San Francisco SF-050019 SFMTA Shared Lane Pavement Marking STP+ FTASTPL-6328076 07/27/2015 \$4,555,660 San Francisco SF-090012 SFMTA Additional Light Rail Vehicles to Expand Muni Rail CMAQ+ FTACML-6328076 07/27/2015 \$10,227/539 San Francisco SF-100023 SFMTA SFMTA: Muni Forward Capital Implementation Program CMAQ+ FTACML-6328075 08/03/2015 S9,123,591 San Francisco SF-110017 SFMTA Alamo Elementary Safe Routes to School SRTS SRTSL-6328004 01/06/2015 \$3.20,701 San Francisco SF-110023 SFMTA Alamo Elementary Safe Routes to School SRTS SRTSL-6328004 01/06/2015 \$3.20,701 San Francisco SF-110035 SFMTA Denman Safe Routes to School SRTS SRTSL-6328006 07/01/2015 \$3.20,701 San Francisco SF-110035 SFMTA Denman Safe Routes to School SRTS SRTSL-6328006 07/01/2015 \$3.20,701 San Francisco SF-110035 SFMTA Proderion Safe Routes to School SRTS SRTSL-6328006 07/01/2015 \$3.20,701 San Francisco SF-130015 SFMTA Prederion Safe Routes to School SRTS SRTSL-6328006 07/01/2015 \$3.20,701 San Francisco SF-130015 SFMTA Prederion Safe Routes									
San Francisco SF-130012 SFDPW SF-Longfellow ES Safe Routes to School CMAQ CML-5934172 03/06/2015 \$477.495									
San Francisco SF-130013 SFDPW SF-ER Taylor ES Safe Routes to School CMAQ CML-5934173 12/10/2014 \$244,329									
San Francisco SF-130014 SFDPW SF- Broadway Chinatown Complete Streets STP STPL-5934174 03/27/2015 \$3,206,545 San Francisco SF-150001 SFDPW John Yehall Chin Safe Routes to School ATP-ST ATPL-5934175 09/10/2015 \$21,000 \$21 San Francisco SF-050019 SFMTA Shared Lane Pavement Marking RIP-TE RPSTPIE-5934123 06/19/2015 \$10,5341 San Francisco SF-050034 SFMTA Light Rail Vehicle Overhaul Program STP+ FTASTPL-6328076 07/27/2015 \$4,656,260 SAn Francisco SF-090012 SFMTA Additional Light Rail Vehicle sto Expand Muni Rail CMAQ+ FTACML-6328076 07/27/2015 \$4,656,260 SAn Francisco SF-090032 SFMTA Additional Light Rail Vehicle sto Expand Muni Rail CMAQ+ FTACML-6328074 07/27/2015 \$4,656,260 SAN Francisco SF-090032 SFMTA SFMTA: Muni Forward Capital Implementation Program CMAQ+ FTACML-6328074 07/27/2015 \$4,056,260 SAN Francisco SF-10023 SFMTA SFMTA: Muni Forward Capital Implementation Program CMAQ+ FTACML-6328075 08/03/2015 \$9,123,591 SAN Francisco SF-110023 SFMTA Alamo Elementary Safe Routes to School SRTS SRTSL-63280040 11/04/2014 \$558,358 SAN Francisco SF-110032 SFMTA Upgrade Traffic Signals - Masonic Avenue HSIP HSIPL-6328048 03/30/2015 \$32,677) SAN Francisco SF-110034 SFMTA Denman Safe Routes to School SRTS SRTSL-63280040 03/30/2015 \$32,677) SAN Francisco SF-110035 SFMTA Tenderloin Safe Routes to School SRTS SRTSL-63280050 07/01/2015 \$724,155 SAN Francisco SF-110037 SFMTA Tenderloin Safe Routes to School SRTS SRTSL-63280050 07/01/2015 \$724,155 SAN Francisco SF-110037 SFMTA Polk Street Signals (HSIP-04-015) HSIP HSIPL-63280068 06/20/2015 \$1,294,000 SAN Francisco SF-130015 SFMTA Mansell Corridor Complete Streets STP STPL-63280072 11/04/2014 \$1,142,799 SAN Francisco SF-130015 SFMTA SAN Francisco SF-130015 SFMTA SAN Francisco SF-150002 SFMTA SAN Francisco SF-150002 SFMTA SAN F									
San Francisco SF-150001 SEDPW John Yehall Chin Safe Routes to School ATP-ST APIL-5934175 09/10/2015 \$21,000 \$21 San Francisco SF-050019 SFMTA Shared Lane Pavement Marking RIP-TE RPSTPLE-5934123 06/19/2015 \$10,534 San Francisco SF-050034 SFMTA Light Rail Vehicle Overhead Program STP+ FTASTPL-6328076 77/27/2015 \$4,656,260 San Francisco SF-090012 SFMTA Additional Light Rail Vehicle Overhead Program STP+ FTASTPL-6328076 77/27/2015 \$4,656,260 San Francisco SF-090012 SFMTA Additional Light Rail Vehicle Step Ray SFMTA SFMTA Main Forward Capital Implementation Program CMAQ+ FTACML-6328075 07/27/2015 \$10,227,539 San Francisco SF-10017 SFMTA Fulton St. between 8th and 25th Ave, Sidewalk Improvement HSIP HSIPL-6328026 01/06/2015 \$17,012 San Francisco SF-110023 SFMTA Fulton St. between 8th and 25th Ave, Sidewalk Improvement HSIP HSIPL-6328006 01/06/2015 \$17,012 San Francisco SF-110032 SFMTA Alamo Elementary Safe Routes to School SRTS SRTSL-6328040 11/04/2014 \$558,358 San Francisco SF-110034 SFMTA Denman Safe Routes to School SRTS SRTSL-6328050 07/01/2015 \$759,927 San Francisco SF-110035 SFMTA Denman Safe Routes to School SRTS SRTSL-6328050 07/01/2015 \$759,927 San Francisco SF-110037 SFMTA Throughout City and County of San Francisco, Bicycle Sharing Pilot VPPP VPPL-6328064 11/21/2014 \$11,42,799 San Francisco SF-130015 SFMTA Mansell Corridor Complete Streets STP STPL-6328068 06/26/2015 \$1,294,000 San Francisco SF-130022 SFMTA Mansell Corridor Complete Streets STP STPL-6328066 05/29/2015 \$1,294,000 San Francisco SF-130022 SFMTA San Francisco Safer Street Gampaign ATP-ST ATPL-6328073 07/01/2015 \$2,000,000 \$2,000 San Francisco SF-91030 State-Managed									
San Francisco SF-050019 SFMTA Shared Lane Pavement Marking RIP-TE RPSTPLE-5934123 06/19/2015 (\$10,534)									¢21.000
San Francisco SF-050034 SFMTA Light Rail Vehicle Overhaul Program STP+ FTASTPL-6328076 07/27/2015 \$4,656,260									\$21,000
San Francisco SF-090012 SFMTA Additional Light Rail Vehicles to Expand Muni Rail CMAQ+ FTACML-6328074 07/27/2015 \$10,227,539 San Francisco SF-090032 SFMTA SFMTA: Muni Forward Capital Implementation Program CMAQ+ FTACML-6328075 08/03/2015 \$9,123,591 San Francisco SF-110017 SFMTA Fulton St. between 8th and 25th Ave, Sidewalk Improvement HSIP HSIPL-6328026 01/06/2015 \$9,11017 San Francisco SF-110023 SFMTA Alamo Elementary Safe Routes to School SRTS SRTSL-6328040 11/04/2014 \$558,358 San Francisco SF-110032 SFMTA Upgrade Traffic Signals - Masonic Avenue HSIP HSIPL-6328048 03/30/2015 \$33,07/10 \$									
San Francisco SF-090032 SFMTA SFMTA SFMTA SFMTA SFMTA SFMTA SFMTA SFMTA Fulton St. between 8th and 25th Ave., Sidewalk Improvement HSIP HSIPL-6328026 01/06/2015 (\$71,012)									
San Francisco SF-110017 SFMTA Fulton St. between 8th and 25th Ave., Sidewalk Improvement HSIP HSIPL-6328026 01/06/2015 (\$71,012)									
San Francisco SF-110023 SFMTA Alamo Elementary Safe Routes to School SRTS SRTSL-6328040 11/04/2014 \$558,358 San Francisco SF-110032 SFMTA Upgrade Traffic Signals - Masonic Avenue HSIP HSIPL-6328048 03/30/2015 (\$32,677) San Francisco SF-110034 SFMTA Denman Safe Routes to School SRTS SRTSL-6328050 07/01/2015 \$759,927 San Francisco SF-110035 SFMTA Tenderloin Safe Routes to School SRTS SRTSL-6328050 07/01/2015 \$759,927 San Francisco SF-110037 SFMTA Tenderloin Safe Routes to School SRTS SRTSL-6328051 05/07/2015 \$724,155 San Francisco SF-110037 SFMTA Throughout City and County of San Francisco, Bicycle Sharing Pilot VPPP VPPL-6328054 11/21/2014 \$1,142,799 San Francisco SF-130015 SFMTA Polk Street Signals (HSIP6-04-015) HSIP HSIPL-6328068 06/26/2015 \$1,294,000 San Francisco SF-130015 SFMTA Mansell Corridor Complete Streets STP STPL-6328066 05/29/2015 \$1,551,614 San Francisco SF-130022 SFMTA Twin Peaks Connectivity Planning STP STPL-6328067 11/04/2014 \$1167,589 San Francisco SF-150002 SFMTA San Francisco Safer Streets Campaign ATP-ST ATPL-6328073 07/01/2015 \$2,000,000 \$2,000 San Francisco O4163744S State-Managed State-Managed Roadway Roadway ARRA SARRA-Q101153 07/21/2015 \$9,868,298 San Francisco SF-901030 State-Managed US 101 Doyle Drive from Lombard/Richardson to Route 1 Interchange, PULL LANDS State-Managed US 101 Doyle Drive Replacement NHP ACNH-NH-X075041 05/04/2015 (\$8,000,000)									
San Francisco SF-110032 SFMTA Upgrade Traffic Signals - Masonic Avenue HSIP HSIPL-6328048 03/30/2015 (\$32,677)									
San Francisco SF-110034 SFMTA Denman Safe Routes to School SRTS SRTSL-6328050 07/01/2015 \$759,927									
San Francisco SF-110035 SFMTA Tenderloin Safe Routes to School SRTS SRTSL-6328051 05/07/2015 \$724,155 San Francisco SF-110037 SFMTA Throughout City and County of San Francisco, Bicycle Sharing Pilot VPPP VPPL-6328054 11/21/2014 \$1,142,799 San Francisco SF-110056 SFMTA Polk Street Signals (HSIP6-04-015) HSIP HSIPL-6328068 06/26/2015 \$1,294,000 San Francisco SF-130015 SFMTA Mansell Corridor Complete Streets STP STPL-6328066 05/29/2015 \$1,551,614 San Francisco SF-130022 SFMTA Twin Peaks Connectivity Planning STP STPL-6328066 05/29/2015 \$1,551,614 San Francisco SF-150002 SFMTA San Francisco Safer Streets Campaign ATP-ST ATPL-6328073 07/01/2015 \$2,000,000 \$2,000 San Francisco O41637448 State-Managed State-Managed Roadway STP STPL-6328073 O7/21/2015 \$23,697,535 San Francisco O41637448 State-Managed State-Managed Roadway ARRA SARRA-Q101153 O7/21/2015 \$9,868,298 San Francisco SF-991030 State-Managed US 101 Doyle Drive Replacement NHP ACNH-NH-X075041 O5/04/2015 (\$8,000,000)									
San Francisco SF-110037 SFMTA Throughout City and County of San Francisco, Bicycle Sharing Pilot VPPP VPPL-6328054 11/21/2014 \$1,142,799 San Francisco SF-110056 SFMTA Polk Street Signals (HSIP6-04-015) HSIP HSIPL-6328068 06/26/2015 \$1,294,000 San Francisco SF-130015 SFMTA Mansell Corridor Complete Streets STP STPL-6328066 05/29/2015 \$1,551,614 San Francisco SF-130022 SFMTA Twin Peaks Connectivity Planning STP STPL-6328072 11/04/2014 \$167,589 San Francisco SF-150002 SFMTA San Francisco Safer Streets Campaign ATPL-ST ATPL-6328073 07/01/2015 \$2,000,000 \$2,000 San Francisco 04163744S State-Managed State-Managed Roadway NHP SARRA-Q101153 07/21/2015 \$23,697,535 San Francisco 04163744S State-Managed State-Managed Roadway ARRA SARRA-Q101153 07/21/2015 \$9,868,298 San Francisco SF-991030 State-Managed Reconstruction and Rehabilitation									
San Francisco SF-110056 SFMTA Polk Street Signals (HSIP6-04-015) HSIP HSIPL-6328068 06/26/2015 \$1,294,000									
San Francisco SF-130015 SFMTA Mansell Corridor Complete Streets STP STPL-6328066 05/29/2015 \$1,551,614									
San Francisco SF-130022 SFMTA Twin Peaks Connectivity Planning STP STPL-6328072 11/04/2014 \$167,589 San Francisco SF-150002 SFMTA San Francisco Safer Streets Campaign ATP-ST ATPL-6328073 07/01/2015 \$2,000,000 \$2,000 San Francisco O4163744S State-Managed St									
San Francisco SF-150002 SFMTA San Francisco Safer Streets Campaign ATP-ST ATPL-6328073 07/01/2015 \$2,000,000 \$2									
San Francisco 04163744S State-Managed Roadway SF on Rte 101 from pm 8.8-9.2, Doyle Dr Repl, Replace/Rehabilitate NHP SARRA-Q101153 07/21/2015 \$23,697,535 SF on Rte 101 from pm 8.8-9.2, Doyle Dr Repl, Replace/Rehabilitate Roadway ARRA SARRA-Q101153 07/21/2015 \$9,868,298 Sea Francisco SF-991030 State-Managed Reconstruction and Rehabilitation HWY PLHLN10-6204103 07/21/2015 (\$2,030) San Francisco SF-991030 State-Managed US 101 Doyle Drive Replacement NHP ACNH-NH-X075041 05/04/2015 (\$8,000,000)									\$2,000,000
San Francisco 04163744S State-Managed Roadway NHP SARRA-Q101153 07/21/2015 \$23,697,535 San Francisco 04163744S State-Managed SF on Rte 101 from pm 8.8-9.2, Doyle Dr Repl, Replace/Rehabilitate ARRA SARRA-Q101153 07/21/2015 \$9,868,298 San Francisco SF-991030 State-Managed Reconstruction and Rehabilitation HWY PLHLN10-6204103 07/21/2015 (\$2,030) San Francisco SF-991030 State-Managed US 101 Doyle Drive Replacement NHP ACNH-NH-X075041 05/04/2015 (\$8,000,000)	Jan Francisco	JI 130002	5.1.111		01	1111 11 0020070	07/01/2013	ΨΔ,000,000	ΨΔ,000,000
San Francisco 04163744S State-Managed Roadway Search Interchange, San Francisco SF-991030 State-Managed Reconstruction and Rehabilitation Search Francisco SF-991030 State-Managed US 101 Doyle Drive Replacement ARRA SARRA-Q101153 07/21/2015 \$9,868,298 PUBLIC LANDS HWY PLHLN10-6204103 07/21/2015 (\$2,030) Search Francisco SF-991030 State-Managed US 101 Doyle Drive Replacement NHP ACNH-NH-X075041 05/04/2015 (\$8,000,000)	San Francisco	041637449	State-Managed		NHP	SARRA-0101153	07/21/2015	\$23,697,535	
San Francisco 04163744S State-Managed Roadway ARRA SARRA-Q101153 07/21/2015 \$9,868,298 San Francisco SF-991030 State-Managed Reconstruction and Rehabilitation HWY PLHLN10-6204103 07/21/2015 (\$2,030) San Francisco SF-991030 State-Managed US 101 Doyle Drive Replacement NHP ACNH-NH-X075041 05/04/2015 (\$8,000,000)	Juli I Tallel3c0	01100/110	State Manageu		11111	2111111 (10112)	07/11/2013	ΨΕΟ,Ο 77,ΟΟΟ	
Doyle Drive from Lombard/Richardson to Route 1 Interchange, San Francisco SF-991030 State-Managed Reconstruction and Rehabilitation HWY PLHLN10-6204103 07/21/2015 (\$2,030) San Francisco SF-991030 State-Managed US 101 Doyle Drive Replacement NHP ACNH-NH-X075041 05/04/2015 (\$8,000,000)	San Francisco	041637449	State-Managed		ARRA	SARRA-0101153	07/21/2015	\$9,868,208	
San Francisco SF-991030 State-Managed Reconstruction and Rehabilitation HWY PLHLN10-6204103 07/21/2015 (\$2,030) San Francisco SF-991030 State-Managed US 101 Doyle Drive Replacement NHP ACNH-NH-X075041 05/04/2015 (\$8,000,000)	ball I falleisco	011007110	State Planagea			2111111 Q101133	07/21/2013	Ψ 2,000,2 70	
San Francisco SF-991030 State-Managed US 101 Doyle Drive Replacement NHP ACNH-NH-X075041 05/04/2015 (\$8,000,000)	San Francisco	SF-991030	State-Managed			PLHLN10-6204103	07/21/2015	(\$2,030)	
			State-Managed						
San Francisco SF-991030 State-Managed US 101 Doyle Drive Replacement NHP NH-X075046 05/05/2015 \$9,518,799 \$9,680								(, , , , ,	\$9,680,000

County	TIP ID/ EA	Agency	Project Name	Program	Federal Project ID	Oblig Date	Oblig Amount*	Funding Later than 2015
San Francisco	VAR110005	State-Managed	City and County of SF on US 101 at the 23rd Street Overcrossing, Construct Retaining Wall and Reconstruct Slope (TC	NHP	NHP-Q101271	09/10/2015	\$1,223,250	
San Francisco	VAR110044	State-Managed	In the City and County of San Francisco at Crissy Field, Modify and Extend Storm Drain Outfall	NHP	NHP-X075045	09/24/2015	\$5,008,600	
San Francisco	SF-010015	TBJPA	Transbay Term/Caltrain Downtown Ext - Ph.1	CMAQ+	FTACML-6503001	08/03/2015	\$6,000,000	
San Mateo	BRT991003	BART	West Oakland Aerial Structures, Seismic Retrofit	STP	STPLZ-6000040	01/09/2015	(\$502)	
San Mateo	BRT991003	BART	SF to Daly City, M-line Aerial Structures, Seismic Retrofit	STP	STPLZ-6000042	12/17/2014	(\$8)	
San Mateo	SM-130007	Belmont	Belmont Pavement Reconstruction Program	STP	STPL-5268017	01/23/2015	\$534,000	
San Mateo	SM-150004	Belmont	Belmont Village Specific/Implementation Plan	STP	STPL-5268020	04/09/2015	\$440,000	
San Mateo	SM-11048	Daly City	Intersection at Hickey and Callan, Traffic Signal Modification	HSIP	HSIPL-5196037	11/26/2014	(\$53,410)	
San Mateo	SM-130023	Menlo Park	Menlo Park - Willow Rd Traffic Signal Modification	EARMARK - HPP	HPLUL-5273024	05/01/2015	\$202,400	
			El Camino Real at Victoria Avenue, Install New Signal, Bus Pad, and			, ,	,	
San Mateo	SM-090017	Millbrae	Pedestrian Improv	CMAQ	CML-5299012	02/10/2015	(\$306,043)	l
San Mateo	SM-150001	Millbrae	Millbrae Priority Development Area Specific Plan	STP	STPL-5299013	02/06/2015	\$500,000	
buil Fluces	511 150001	Fillibrue	Charter St between Stambaugh and Spring, Crosswalk, Bulb Out, Curb	011	0112 02//010	02/00/2018	4500,000	
San Mateo	SM-110060	Redwood City	Ramp	SRTS	SRTSL-5029030	04/14/2015	(\$57,207)	1
San Mateo	SM-110000 SM-130002	Redwood City	Redwood City Various Streets Overlay	STP	STPL-5029033	02/17/2015	\$548,000	
San Mateo	SM-150002 SM-150003	Redwood City	Redwood City Dwntwn Transit Area Impymts-Streetcar	STP	STP-5029034	04/17/2015	\$450,000	
	SM-050051	Samtrans	SR 82 - El Camino Real Grand Boulevard Initiative	EARMARK - HPP	CML-5267020	12/15/2014		
San Mateo							\$177,838	
San Mateo	SM-050051	Samtrans	Victoria and SR82 (El Camino Real), Install Traffic Signal	EARMARK - HPP	HP21L-6014009	01/27/2015	(\$190,624)	
			San Bruno Street Median and SR82 Improvements,					ĺ
San Mateo	SM-110011	San Bruno	Landscaping Median	CMAQ	CML-5226018	02/24/2015	(\$41,046)	
San Mateo	SM-110071	San Carlos	Phelps, Wellington, San Carlos, Install Sidewalks, Ramps, Crosswalk	SRTS	SRTSL-5267018	01/08/2015	(\$977)	
San Mateo	SM-130012	San Carlos	San Carlos Streetscape and Ped Improvments	CMAQ	CML-5267021	02/11/2015	\$725,000	
			Delaware from Charles Lane to Sunnybrae, Street Improvements and					l
San Mateo	SM-110007	San Mateo (City)	Bike Lane	CMAQ	CML-5102038	01/08/2015	(\$263)	
San Mateo	SM-110064	San Mateo (City)	North Central Pedestrian Improvement Program	CMAQ	CML-5102042	05/01/2015	\$1,222,574	
San Mateo	SM-130004	San Mateo (City)	Mount Diablo Ave. Rehabilitation	STP	STPL-5102043	02/03/2015	\$270,000	
San Mateo	SM-150006	San Mateo (City)	City of San Mateo Car Sharing Program	CMAQ	CMLNI-5102046	05/22/2015	\$210,000	ĺ
San Mateo	SM-110067	San Mateo CCAG	Local PDA Planning - San Mateo	STP	STPL-6419022	02/11/2015	\$302,000	
San Mateo	SM-110035	San Mateo County	Resurfacing of Pescadero Creek Road	STP	STPL-5935061	03/26/2015	(\$125,328)	
San Mateo	SM-110044	San Mateo County	BRIDGE NO. 35C0043, SKYLINE BLVD, CRYSTAL SPRINGS	BRIDGE	BRLO-5935053	07/01/2015	\$3,000,000	
San Mateo	SM-110045	San Mateo County	PM00041, Bridge Preventive Maintenance Program	BRIDGE	BPMP-5935062	08/14/2015	\$54,021	
San Mateo	SM-130015	San Mateo County	Semicircular Rd Bicycle / Ped Access Improvements	CMAQ	CML-5935070	02/11/2015	\$320,000	
San Mateo	SM-110055	South San Francisco		SRTS	SRTSL-5177029	03/19/2015	\$91,800	
San Mateo	SM-110066	South San Francisco		HSIP	HSIPL-5177031	02/06/2015	\$242,000	
San Mateo	SM-110078	South San Francisco		HSIP	HSIPL-5177034	11/07/2014	\$125,800	
Bull Places	511 110070		Various Bridges Located in City of South San Francisco, Bridge		11011 21 0177 001	11/0//2011	ψ120)000	
San Mateo	VAR110045	South San Francisco	Preventative Maintenance	BRIDGE	BPMP-5177026	11/21/2014	(\$73,953)	ĺ
San Mateo	04061P081S	State-Managed	San Mateo Co. Non Interstate Var. Locations, Preliminary Engineering	ER	ER-4362005	01/14/2015	(\$417)	
Jan Macco	010011 0013	Juic Manageu	San Mateo Co, Non Interstate var. Educations, Frenminary Engineering San Mateo Co, Near Pigeon Point, at 0.3 mi N of the Santa Cruz Co Line,	LIK	ER 1302003	01/11/2013	(ψτ1/)	
San Mateo	0413000413S	State-Managed	Emergency Relief - Storm Damage Repair, Washout	ER	-21X1001	10/27/2014	(\$55,774)	1
San Mateo San Mateo	0413000413S 0413000453L	State-Managed State-Managed	Portola Rd, Replace Culvert , Head Wall, Trash Rack	ER	ER-22X0005	08/11/2015	\$22,169	
San Mateo	0414000062L	State-Managed	Woodland Ave, Emergency Opening	ER	ER-22X0007	05/29/2015	\$301,195	
0 1	14maa=2244	Civil No. 3	Near La Honda, Skylonda and Woodside from Pescadero Road to Tripp	CMD	CMD DCC 40 40	04 /05 /0015	(400 6 = 1 = 1	
San Mateo	MTC050011	State-Managed	Road, Install Centerline Rumble Strip (TC)	STP	STP-P084040	01/05/2015	(\$226,510)	
			In San Mateo County on I-280 near Los Altos Hills, from the Santa Clara					
San Mateo	MTC050011	State-Managed	County, Replace Landscape (TC)	NHS	-X081025	02/02/2015	(\$2,045,850)	
			Menlo Park and Atherton on Rt 82 from San Mateo County Line to					ĺ
San Mateo	REG090058	State-Managed	Berkshire Avenue, Cold Plan Pavement and Overlay (TC)	STP	STP-P082021	10/27/2014	(\$453,350)	
	·		In San Mateo County on US 101 in the City of Burlingame, Reconfigure					1
San Mateo	SM-050028	State-Managed	the Broadway Interchange (TC)	NHP	NHP-Q101237	09/24/2015	\$16,960,565	
		Ĭ	In San Mateo County on US 101 in the City of Burlingame, Reconfigure	EQUITY BONUS	· · · · · · · · · · · · · · · · · · ·	, ,	, , , , , ,	

					·			Funding Later
County	TIP ID/ EA	Agency	Project Name	Program	Federal Project ID	Oblig Date	Oblig Amount*	than 2015
			Route 1 in the City of Pacifica at Devil's Slide Tunnel, Install Base (Bay					
San Mateo	SM-979013	State-Managed	Area Security Enhancement)	ER	ACSTP-1187014	09/24/2015	\$2,852,108	
			In San Mateo and Solano Counties on SR 92 pm 5.34/6.27 and SR 780					
San Mateo	VAR110004	State-Managed	pm 1.46/2.34, Install Mid-West Guardrail System Along Embankment	HSIP	HSSTPG-000C391	09/24/2015	\$1,572,200	
			In San Mateo County at Various Locations on Interstate Route 280,					
San Mateo	VAR110004	State-Managed	Update Metal Beam Guardrail Transition Railing	HSIP	HSNHPIG-2801142	09/24/2015	\$3,700,100	
San Mateo	VAR110004	State-Managed	In the City of Millbrae at Millwood Drive, Install Traffic Signal(TC)	HSIP	HSNHPG-P082024	09/24/2015	\$338,900	
			In/Near So SF, Rt 380 to So Airport Blvd; also Rts 35, 280 & 380 @ Var					
San Mateo	VAR110004	State-Managed	Locations, Construct Roadside Pav, Access Gates & Reloc (TC)	NHP	NHP-X081027	08/25/2015	\$634,523	
			In/near So SF, Rt 380 to So Airport Blvd; also Rts 35, 280 & 380 @ Var	EQUITY BONUS				
San Mateo	VAR110004	State-Managed	Locations, Construct Roadside Pav, Access Gates & Reloc (TC)	LIMITATION	NHP-X081027	08/25/2015	\$453,077	
	***************************************		In El Granada from 0.2 mile West to Coronado Street Intersection, Install		D004500	00/00/00/	** ***	
San Mateo	VAR110005	State-Managed	RSP, Construct Paved Trail (TC)	NHP	NHP-P001598	09/02/2015	\$1,139,600	
C. Mater	WAD110042	Contract Manager	In San Mateo County At Various Locations., Construct Curb Ramps And	CTID	CTD 000C270	00/24/2015	(#106.400)	
San Mateo	VAR110042	State-Managed	Passageways (TC)	STP	STP-000C378	09/24/2015	(\$106,490)	
C. Mater	WAD110044	Chata Managad	US 101 near East Palo Alto, at the Santa Clara County Line, Replace	NIID	. /- 0000266	00/24/2015	(#1 552 075)	
San Mateo	VAR110044	State-Managed	Bridge Structure at SF Creek Bridge (TC)	NHP	n/a-000C366	09/24/2015	(\$1,552,075)	
Can Matao	WAD110044	Ctata Managad	In the City of San Bruno, on Route 280 at the Sneath Lane Overcrossing,	IM	NUDI 2001127	00/22/2015	(\$227.224)	
San Mateo	VAR110044	State-Managed	Seismic Retrofit (TC) On US101 in the City of Brisbane at the Sierra Point Overhead Bridge,	IM	NHPI-2801137	09/22/2015	(\$327,234)	
San Mateo	VAR110044	State Managed	•	NHP	NHP-Q101265	07/02/2015	\$5,497,900	
Sali Mateo	VAK110044	State-Managed	Spot Blast Clean & Paint the Girders and Bent (TC)	NHP	NHP-Q101205	07/02/2013	\$5,497,900	
San Mateo	VAR991007	ТВЈРА	Tilton Ave, E. Poplar, Santa Inez & Monte Diablo, Bridge Rehabilitation	BRIDGE	STPLZ-6170026	01/27/2015	(\$1)	
Santa Clara	SCL130017	Campbell	Virginia Avenue Sidewalks	CMAQ	CML-5306028	03/19/2015	\$708,000	
Janta Ciara	301130017	Campben	Bubb Rd (McClellan-Stevens Crk), Wolfe Rd (South Side I-280 to North	CMAQ	GML-3300020	03/17/2013	\$700,000	
Santa Clara	SCL110022	Cupertino	Side I-280), Road Rehabilitation	STP	STPL-5318027	11/26/2014	(\$1,698)	
Santa Clara	SCL130025	Gilroy	Eigleberry Street Resurfacing	STP	STPL-5034025	11/21/2014	(\$17,000)	
Santa Clara	SCL110110	Los Altos	Bridge No. 37c0115, Fremont Avenue, Over Permanent	BRIDGE	BHLS-5309004	03/12/2015	\$1,482,878	
Santa Clara	SCL130013	Los Altos Hills	El Monte Road Preservation	STP	STPL-5324007	02/11/2015	\$186,000	
Santa Clara	SCL130014	Los Gatos	Hillside Road Preservation	STP	STPL-5067020	02/26/2015	\$139,000	
Santa Clara	SCL130035	Milpitas	Milpitas Various Streets and Roads Preservation	STP	STPL-5314010	03/17/2015	\$1,652,000	
Santa Clara	SCL110125	MTC	Local PDA Planning - Santa Clara	STP	STPL-6084186	01/23/2015	\$740,305	
Santa Clara	SCL110125	MTC	Local PDA Planning - Santa Clara	STP	STPL-6264068	05/22/2015	\$899,000	
Santa Clara	SCL110048	Palo Alto	City of Palo Alto Alma Street HSIP Project	HSIP	HSIPL-5100014	12/14/2014	(\$202)	
			Newell Rd Over San Francisquito Creek, Bridge 37C0223, Bridge					
Santa Clara	VAR110045	Palo Alto	Replacement	BRIDGE	BRLS-5100017	05/06/2015	\$429,852	
Santa Clara	SCL050039	San Jose	Almaden Expwy Pedestrian Overcrossing, Bike/Ped Bridge	STP	DEMO05-5005088	10/24/2014	(\$68,773)	
Santa Clara	SCL110016	San Jose	Innovative Bicycle Detection System	CMAQ	CML-5005106	04/15/2015	(\$1,500,000)	
Santa Clara	SCL110034	San Jose	San Jose - San Carlos Multimodal Phase 2	STP	STPCML-5005104	06/05/2015	(\$310,936)	
Santa Clara	SCL110117	San Jose	Park Avenue Multi-Modal Improvements	RIP	RPSTPL-5005130	04/15/2015	\$1,456,000	
Santa Clara	SCL110128	San Jose	North First Street Bicycle Lane Improvements	HSIP	HSIPL-5005123	04/15/2015	\$800,000	
			Bucknall Rd. between Mayfield to Woodglen Dr., Construct Curb, Gutter,	_				
Santa Clara	SCL110136	San Jose	Sidewalk, Pavement, Lights	SRTS	SRTSL-5005124	10/08/2014	\$34,077	
Santa Clara	SCL130005	San Jose	San Jose Citywide Pavement Management Program	STP	STPL-5005134	05/01/2015	\$0	\$11,003,000
Santa Clara	SCL130007	San Jose	Jackson Ave Bicycle and Pedestrian Improvements	CMAQ	CML-5005125	04/16/2015	\$975,000	
Santa Clara	SCL130010	San Jose	San Jose Pedestrian Oriented Traffic Signals	CMAQ	CML-5005127	05/01/2015	\$700,000	
Santa Clara	SCL130012	San Jose	The Alameda Grand Blvd. Phase 2	CMAQ	CML-5005129	04/06/2015	\$3,150,000	
Santa Clara	SCL130036	San Jose	San Jose Smart Intersections Program	CMAQ	CML-5005139	02/17/2015	\$360,800	
Santa Clara	SCL150002	San Jose	Coyote Creek Trail Reach 5.3 (Brokaw to UPRR)	STP	STPL-5005140	05/08/2015	\$712,700	
Santa Clara	REG090063	Santa Clara County Santa Clara County	Stanford University, ITS High Priority Parking Pricing San Tomas Expressway Box Culvert Rehabilitation	VPPP STP	VPPPL-5937170	01/08/2015	(\$12,276)	
Santa Clara	SCL090002 SCL090002	Santa Clara County Santa Clara County		STP	DEMO08L-5937137	11/03/2014	\$707,173	
Santa Clara Santa Clara	SCL110003	Santa Clara County	San Tomas Expressway Box Culvert Rehabilitation Brdg# 37C0117, Loyola Dr Bridge Widening	BRIDGE	DEMO08L-5937137 BHLO-5937174	02/20/2015 03/26/2015	(\$2,149,810) \$4,148,950	
Santa Clara	SCL110003		Bridge #37C0117, Loyola Dr. Bridge Widening Bridge #37C0096 Uvas Rd over Llagas Creek	BRIDGE	BRLO-5937106	09/16/2015	\$4,148,950	\$3,284,463
Santa Clara Santa Clara	SCL110066 SCL110076	Santa Clara County	Bridge #37C0574 Stevens Cyn Rd over Stevens Creek	BRIDGE	BRLO-5937106 BRLO-5937107	03/06/2015	\$2,321,600	\$3,284,463
Janua Giai d	2CF1100/0	Janta Giara Coulity	Emapy F. 4.1.0. C44	DUIDGE	PULC.222/10/	03/00/2013	\$4,341,000	

County	TIP ID/ EA	Agency	Project Name	Program	Federal Project ID	Oblig Date	Oblig Amount*	Funding Later than 2015
Santa Clara Santa Clara	SCL110077 SCL130022	Santa Clara County Santa Clara County	Bridge #37C0575 Stevens Cyn Rd over Stevens Creek San Tomas Aquino Spur Multi-Use Trail Phase 2	BRIDGE CMAQ	BRLO-5937109 CML-5937197	03/06/2015 02/17/2015	\$2,733,000 \$3,234,000	
Santa Clara	VAR110045	Santa Clara County	Gilroy Hot Springs Rd/Hollow Hunting Creek, Scour Countermeasures, Br #37c0538 (TC)	BRIDGE	BHLO-5937144	01/23/2015	(\$43,007)	
Santa Clara	VAR110045	Santa Clara County	Helyer Ave/ Coyote Creek, Bridge#37c0541, Construct Scour Countermeasure	BRIDGE	BHLS-5937148	01/06/2015	(\$76,604)	
Controller	WAD11004F	Controller Control	Stevens Canyon Rd/ Stevens Ck,Bridge#37c0571, Construct Scour	DDIDGE	DIII O 5027140	01 /1 / /2015	(475.454)	
Santa Clara Santa Clara	VAR110045 VAR110045	Santa Clara County Santa Clara County	Countermeasure (TC)	BRIDGE BRIDGE	BHLO-5937149 BPMP-5937154	01/14/2015 01/08/2015	(\$75,151) (\$127,610)	
Santa Clara Santa Clara	VAR110045 VAR110045	Santa Clara County	Gilman Rd over Llagas Creek, Bridge Preventive Maintenance (TC) Thomas Rd - Luchessa Rd over Carnadero Creek, Gilroy, Br # 37c00580, Bridge Preventive Maintenance	BRIDGE	BPMP-5937154 BPMP-5937157	01/08/2015	(\$127,610)	
Santa Clara	VAR11045	Santa Clara County	Watsonville Rd over Llagas Creek, Morgan Hill (Bridge # 37c0092), Bridge Preventive Maintenance	BRIDGE	BPMP-5937151	01/08/2015	(\$70,761)	
Santa Clara	SCL110112	Saratoga	Bridge No. 37C0114: Quito Road Bridge Replacement	BRIDGE	BRLS-5332004	12/01/2014	\$354,120	
Santa Clara Santa Clara	040000968S 04448804S	State-Managed State-Managed	On Route 101, near Sunnyvale from pm 45.9 to 46.4 in Santa Clara County., AC Resurfacing, PCC Grinding and Slab (TC) Gilroy-Vicinity of Uvas Creek Bridge, Bridge Scour Mitigation	NHS BRIDGE	NH-Q101205 ACBRSTP-P152072	10/27/2014 10/27/2014	(\$328,171) (\$20,295)	
Salita Cial a	044400043	State-Manageu	Santa Clara Co Rtes 17 & 880 @ Var. Locations, Install 12 CCTV Cameras	DRIDGE	ACDR31F-F132072	10/2//2014	(\$20,295)	
Santa Clara	MTC050006	State-Managed	(TC)	STP	STP-X085045	10/27/2014	(\$185,016)	
Santa Clara	MTC050006	State-Managed	In Santa Clara Co -Rts 101 & 237 @ Vari Locs*, install 21 CCTV Cameras	STP	STP-X085046	06/09/2015	(\$1,129,267)	
Santa Clara	MTC050011	State-Managed	In San Jose 0.2 mile North of Leigh Ave Overcrossing to Union Ave Overcrossing, Improve Drainage Facilities (TC)	STP	STP-P085052	07/24/2015	\$98,224	
Santa Clara	REG090058	State-Managed	Santa Clara, Sunnyvale & Mountain View - Lawrence Expwy to 0.4 mile W/O rt 82/85, Cold Plane and Place Hot Mix Asphalt (TC)	STP	STP-P082020	03/06/2015	(\$330,242)	
Santa Clara	SCL050033	State-Managed	RT 101 from 280/680 I/C to Yerba Buena Road, Operational Improvement Project	BRIDGE	NHBR-Q101167	10/24/2014	(\$13,995)	
Santa Clara	VAR110003	State-Managed	In Cupertino and Los Altos from Tantau Ave Overcrossing to Foothill Expressway, Resurface AC Shder Replace PCC Slabs Guardrail(TC)	NHP	NHPI-2801140	09/24/2015	(\$1,245,659)	
Santa Clara	VAR110003	State-Managed	In Cupertino, from Tantau Ave Overcrossing to Foothill Expressway, Rehabilitate Pavement/Curb Ramps (TC)	NHP	NHPI-2801143	09/10/2015	\$3,309,000	
Santa Clara	VAR110003	State-Managed State-Managed	In the City of Gilroy on SR 152 from SR 101 to SR 156, Pavement Preservation Project (TC)	STP	NHP-P152083	09/24/2015	(\$1,535,131)	
Santa Clara	VAR110004	State-Managed	Sunnyvale @ Var Locations (0.5 Mile W/o Lawrence Expwy to 0.7 Mile E/o Sr82/85, Drainage Improvement Project (TC)	HSIP	HSNHP-P082025	09/08/2015	\$5,963,280	
Santa Clara	VAR110004	State-Managed	On SR 9 at Various Locations from 2.0 miles East of Heather Heights Rd to 6th St, Upgrade Shoulder and Provide Minor Realignment (TC)	HSIP	HSSTP-S009019	08/20/2015	\$2,646,000	
Santa Clara	VAR110004	State-Managed	In San Jose, South of Route 101 and North of Airport Parkway Undercrossing, Replace K-Rail Barrier with Metal Beam Guardrail	HSIP	HSNHG-S087029	09/17/2015	\$477,900	
Santa Clara	VAR110005	State-Managed	In San Jose, at Minor Avenue., Construct Geo-Synthetic Reinforced Embt (TC)	IM	NHPI-2801141	09/24/2015	\$1,977,000	
Santa Clara	VAR110005	State-Managed	In Saratoga 0.84 mile West of Sanborn Road, Storm Damage Repair/Tie-Back Wall (TC)	STP	STP-S009018	09/24/2015	\$7,259	
Santa Clara	VAR110031	State-Managed	On State Route 152 from Pacheco Creek to Santa Clara/Merced County Line, Cold Plane AC Pavement and Place Rhma-g (TC)	NHP	NHP-P152086	08/28/2015	\$3,951,800	
Santa Clara	VAR110031	State-Managed	On State Route 237 from Fair Oaks Ave O/C to No 1st Street O/C., Cold Plane AC Pavement and Place Rhma-g (TC)	NHP	ACNHP-P237011	09/24/2015	\$2,711,200	
Santa Clara	VAR110044	State-Managed	Routes 85, 87, 101, 237, 280, 680 and 880 at Various Locations, Bridge Rehabilitation (TC)	BRIDGE	STP-X085056	09/17/2015	(\$9,519)	
Santa Clara	VAR9910007	State-Managed	Santa Clara St over Coyote Creek (Br#37C0033), Bridge Replacement	BRIDGE	BRLS-5005089	03/12/2015	(\$20,054)	
Santa Clara	SCL110109	Sunnyvale	Bridge No. 37C0765 Fair Oaks Ave Over Caltrain, UP	BRIDGE	BHLS-5213039	03/26/2015	\$1,757,321	

County	TIP ID/ EA	Agency	Project Name	Program	Federal Project ID	Oblig Date	Oblig Amount*	Funding Later than 2015
Santa Clara	SCL110115	Sunnyvale	Remington/Bernardo Traffic Signal	HSIP	HSIPL-5213045	04/15/2015	(\$47,032)	
Santa Clara	SCL110127	Sunnyvale	Mathilda Maude Traffic Signal Safety Modifications	HSIP	HSIP5-5213049	02/11/2015	\$237,100	
Santa Clara	SCL110129	Sunnyvale	Sunnyvale Saratoga/Fremont Signal Safety Project	HSIP	HSIP5-5213048	02/17/2015	\$205,100	
Santa Clara	SCL130029	Sunnyvale	Fair Oaks Avenue Bikeway and Street Enhancements	CMAQ	CML-5213051	02/19/2015	\$143,700	
Santa Clara	SCL130033	Sunnyvale	Duane Avenue Roadway Preservation	STP	STPL-5213050	05/22/2015	\$1,296,000	
Santa Clara	SCL991063	Sunnyvale	Sunnyvale on Borregas Ave at Hwy 101/Rt 237, Construct Bridges for Pedestrian	BRIDGE	STPE-P085043	02/17/2015	\$98,640	
Santa Clara	VAR110012	Sunnyvale	Columbia MS, Peterson MS, SVA ES & Cupertino MS (MS Middleschool, ES Elementary), Sidewalks, Bulbouts, Curb Ramps, Signages, Markers	SRTS	SRTSL-5213044	09/10/2015	\$730,000	
Santa Clara	SCL010040	VTA	152/156 Interchange Improvements, Construct Flyover(W/B152 - S/B 156)	STP	STPL-6264016	10/23/2014	(\$33,366)	
			Interstate 880, Interstate 280 & Steven Creek Blvd Interchange, San Jose,		*****************	07/00/00/7	(AT (T TOO)	
Santa Clara	SCL070002	VTA	Interchange Improvement	EARMARK - HPP	HPLUL-6264030	07/30/2015	(\$565,788)	
Santa Clara	SCL070041	VTA	SR 87 (Branham Lane to Julian St), Landscaping	STP	STPL-6264036	10/23/2014	(\$6,348)	
Santa Clara	SCL130044	VTA	I-880 Stevens Creek Landscaping	EARMARK	HPLUL-6264065	11/21/2014	\$565,788	
Santa Clara	SCL990031	VTA	San Jose on Rt 87 from Rt 280 to Rt 85/87 I/C, HOV & Collector	NHS	ACNH-NH-S087027	10/28/2014	(\$14)	
Santa Clara	SCL990046	VTA	VTA: Preventive Maintenance	STP+	FTASTPL-6264067	04/17/2015	\$8,000,000	
Solano	SOL130009	Benicia	Benicia Safe Routes to Schools Infrastructure Imps	CMAQ	CML-5003028	12/10/2014	(\$298)	
Solano	SOL130013	Dixon	West A Street Preservation	STP	STPL-5056019	07/07/2015	\$584,000	
Solano	SOL130002	Fairfield	Beck Avenue Preservation	STP FARMARK HDD	STPL-5132042	05/22/2015	\$1,350,135	
Solano	SOL070012	Solano County	Cordelia Hills Sky Valley	EARMARK - HPP EARMARK - HPP	HPLUL-5923094	07/14/2015	\$2,019,760	
Solano	SOL070021	Solano County	Travis AFB: South Gate Improvement Project	EARMARK - HPP	HPLUL-5923083	05/01/2015	\$1,641,283	
Solano	SOL070048	Solano County	Vanden Rd. at North Gate of Travis AFB, Roadway Safety Improvement	EARMARK - HPP	HPLUL-5923089	10/23/2014	(\$102,204)	
0.1	001 00000 0	0.1.0	Allendale Rd. Bunker Station Rd, Cantelow Rd, King Rd, and Various,	CMD.	CEDI 5000400	04 (00 (004 5	cha	
Solano	SOL090027	Solano County	Pavement Rehabilitation	STP	STPL-5923100	01/22/2015	(\$1)	
Solano	SOL090035	Solano County	Vacaville-Dixon Bicycle Route (Phase 5)	CMAQ	CML-5923110	06/26/2015	\$1,140,000	
Solano	SOL090035	Solano County	Vacaville-Dixon Bicycle Route (Phase 5)	STP	CML-5923110	06/26/2015	\$600,000	
Solano	SOL110036	Solano County	Roadway Preservation in Solano County	STP	STPL-5923111	05/07/2015	\$601,750	
Solano	SOL110050	Solano County	Midway Sievers Safety Improvement	HSIP	HRRRL-5923104	05/01/2015	\$844,400	
Solano	VAR991007	Solano County	Gordon Valley Rd over Gordon Creek, Bridge Replacement	BRIDGE	BRLS-5923080	11/12/2014	(\$25,180)	
Solano	SOL150001	STA	Ingraining Walking & Rolling into School Culture	ATP-ST	ATPL-6249039	06/19/2015	\$388,000	
Solano	040T10U4S	State-Managed	1.1 km E/O Walters Rd in Suisun to Currie Rd., Rehabilitate Roadway	STP	STP-P012100	10/27/2014	(\$1,267,561)	
Solano	0415000072S	State-Managed	In Solano Co, in Vallejo, from Walnut Avenue to Mare Island Channel, Emergency Relief - Earthquake Damage	ER	ER-25E4001	09/15/2015	\$1,144,000	
			Solano County, Various Locations, Various Postmiles, Emergency Relief-	n-				
Solano	0415000115S	State-Managed	Napa Eq Damage Repair	ER	ER-25E7001	03/25/2015	\$3,156	
Solano	MTC050006	State-Managed	In Fairfield at the EB Cordelia Truck Scale, Relocate and Expand Truck Scale	NHP	NH-X095023	09/23/2015	\$714	
Solano	MTC050009	State-Managed	On Rte 80 in Solono Co fr 1 mile west of Pedrick Rd Overcrossing to Yolo Co Line, Road Resurfacing and Approach slab Replacement TC	IM	IM-0802357	10/28/2014	(\$5,698,280)	
Solano	VAR110003	State-Managed	In Solano County, from Route 780 to 80, Rehabilitate Pavement (TC)	NHP	NHPI-6801073	09/24/2015	(\$1,126,988)	
Solano	VAR110031	State-Managed	On SR 780 from the Park Rd U/C to Lemon Street, Place Rhma Overlay (TC)	NHP	NHPI-7802366	09/24/2015	\$4,166,000	
Solano	SOL110046	Suisun City	Walters Rd/Pintail Dr Traffic Signal- HSIP6-04-025	HSIP	HSIPL-5032027	03/26/2015	\$318,000	
Solano	SOL070026	Vacaville	Ulatis Creek from Ulatis Dr to Leisure Town Road, Class 1 Bike Path	CMAQ	CML-5094046	01/27/2015	(\$3,566)	
Solano	SOL130016	Vacaville	Vacaville SRTS Infrastructure Improvements	CMAQ	CML-5094063	02/06/2015	\$40,000	
Solano	SOL050048	Vallejo	Downtown Vallejo Square, Pedestrian Enhancements, Landscape	STP	STP-5030042	11/26/2014	(\$548)	
Solano	SOL050048	Vallejo	Sacramento St. from Georgia to Maine, Virginia St. from Marin to Sacramento, Downtown Streetscape	CMAQ	RPSTPLE-5030052	04/23/2015	(\$231,744)	

TABLE 1: FHWA LOCALLY AND STATE-MANAGED PROJECTS OBLIGATIONS, FFY 2014-15

					· · · · · · · · · · · · · · · · · · ·			
County	TIP ID/ EA	Agency	Project Name	Program	Federal Project ID	Oblig Date	Oblig Amount*	Funding Later than 2015
Solano	SOL110023	Vallejo	Bridge - Mare Island Causeway West Approach	BRIDGE	BRLS-5030054	11/26/2014	\$2,209,827	
Solano	SOL110035	Vallejo	Vallejo Downtown Streetscape	STP	TCSPCML-5030058	10/30/2014	\$400,000	
Solano	SOL110035	Vallejo	Vallejo Downtown Streetscape	STP	TCSPCML-5030058	08/04/2015	\$317,235	
Solano	SOL130015	Vallejo	Vallejo SRTS Infrastructure Improvements	CMAQ	CML-5030059	03/06/2015	\$18,000	
Sonoma	SON130008	Cotati	Cotati - Old Redwood Highway S. Preservation	STP	STPL-5383011	05/08/2015	\$250,000	
Sonoma	SON130005	Healdsburg	Healdsburg Various Streets & Roads Rehabilitation	STP	STPL-5027018	06/11/2015	\$250,000	
Sonoma	SON130002	Petaluma	Petaluma Complete Streets	STP	STPL-5022055	05/22/2015	\$1,609,000	
Sonoma	SON090032	Rohnert Park	Copeland Creek in Rohnert Park, Pedestrian and Bike Path (TC)	RIP	RPSTPLE-5379018	03/17/2015	(\$43,904)	
Sonoma	SON130009	Rohnert Park	Rohnert Park Various Streets Preservation	STP	STPL-5379020	03/26/2015	\$1,103,000	
Sonoma	SON070004	SCTA	US 101 Marin/Sonoma Narrows (Sonoma)	EARMARK - HPP	HPLU-6204120	11/21/2014	\$480,507	
Sonoma	SON130004	Sebastopol	Sebastopol Various Streets and Roads Preservation	STP	STPL-5123015	03/26/2015	\$249,392	
Sonoma	SON090002	SMART	Sonoma Marin Area Rail Corridor	RIP	RPSTPL-6411007	09/08/2015	\$4,043,000	
Sonoma	SON110046	Sonoma (City)	Chase St Bridge over Nathanson Creek (20C0497)	BRIDGE	BRLS-5114016	06/19/2015	\$79,677	
Sonoma	SON130011	Sonoma (City)	Sonoma Various Streets and Roads Preservation	STP	STPL-5114017	05/01/2015	\$250,000	
Sonoma	REG090001	Sonoma County	8 Schools within Sonoma County, Implementation of SRTS Program	SRTS	SRTSLNI-5920114	06/04/2015	(\$2,575)	
Sonoma	SON110009	Sonoma County	Sonoma County 2010 Pavement Preservation Program	STP	STPL-5920123	04/09/2015	(\$345,151)	
Sonoma	SON110025	Sonoma County	Replace Hauser Bridge over Gualala River 20C0240	BRIDGE	BRLO-5920125	04/17/2015	\$50,000	
Sonoma	SON110036	Sonoma County	Bridge No. 20c0155, Wohler Rd. over Russian River	BRIDGE	STPLZ-5920137	09/10/2015	\$3,718,260	\$3,718,260
Sonoma	SON110037	Sonoma County	Bridge No. 20c0227, Geysers rd. over Frasier Cr.	BRIDGE	BRLO-5920129	07/14/2015	\$686,250	\$812,000
Sonoma	SON110039	Sonoma County	Bridge No. 20c0406, River Rd over Gill Creek	BRIDGE	BRLO-5920131	12/30/2014	(\$46,670)	
Sonoma	SON110040	Sonoma County	Bridge No. 20c0018, Bohemian Hwy over Russian River	BRIDGE	STPLZ-5920135	08/04/2015	\$2,458,921	
Sonoma	SON110057	Sonoma County	Adobe Road at E. Washington St (HRRR2-04-022)	HRRR	HRRRL-5920113	05/13/2015	\$850,500	
Sonoma	SON130001	Sonoma County	Within Sonoma County, Sonoma County Urban Footprint Planning	STP	STPL-5920141	07/24/2015	\$250,000	
Sonoma	SON130014	Sonoma County	Sonoma County - Safe Routes to School Program	STP	STPLNI-5920145	03/12/2015	\$1,379,000	
Sonoma	SON150001	Sonoma County	PDA Planning - Springs Area Plan	STP	STPL-5920148	02/17/2015	\$450,000	
Sonoma	SON150002	Sonoma County	PDA Planning - Airport Station/Specific Plan Amend	STP	STPL-5920147	02/17/2015	\$350,000	
			Franz Valley School Road over Franz Creek (20c0326), Replace Bridge					
Sonoma	VAR110045	Sonoma County	(TC)	BRIDGE	BRLO-5920149	08/25/2015	\$500,750	
			1.8 mi N/O Tolay Creek Br to Yellow Creek Br from Arroyo Seco Br to					
Sonoma	0400000323S	State-Managed	Napa Co Line, Install Rumble Strips (TC)	HSIP	HSSTP-P121023	12/23/2014	(\$3,940)	
			Sonoma Co., SR 128 at Geyserville, at the Russian River Bridge,					
Sonoma	041G1804S	State-Managed	Emergency Relief Storm Damage Repair	ER	ER-4717001	07/07/2015	(\$1,157,394)	
			Son Co, Near the Town of Guerneville, Adjacent to Pocket Cyn Creek,					
Sonoma	041G2904S	State-Managed	Emergency Relief Storm Damage Repair	ER	ER-4718001	09/08/2015	(\$456,415)	
Sonoma	04245414S	State-Managed	Son101 HOV - Route 12 to Steele Lane, Construct HOV lanes	NHS	NH-Q101107	10/23/2014	(\$359,106)	
			Near Vallaget Magazine Cylrond Boding J Cyl. By Bridge B. J.					
Sonoma	044A8704S	State-Managed	Near Kellog at Maacama Crk and Redwood Crk Br , Bridge Replacement	BRIDGE	BRSTP-P128044	12/23/2014	(\$446,995)	
Sonoma	SON070026	State-Managed	Rehab King Ridge Bridge over Austin Crk 20C0433	BRIDGE	BHLO-5920106	12/30/2014	(\$122,653)	·
Sonoma	SON070026	State-Managed	Rehab King Ridge Bridge over Austin Crk 20C0433	BRIDGE	BRLO-5920146	07/16/2015	\$428,000	\$428,000
			In the City of Santa Rosa at College Avenue Undercrossing, Major					
Sonoma	SON110001	State-Managed	Widening Project (TC)	NHP	NHP-Q101236	09/24/2015	\$1,362,000	
Sonoma	SON990001	State-Managed	Son 101 from Rt 12 to Steele Lane, Widen Fwy to 6 Lanes	NHS	NH-Q101065	11/17/2014	\$96,937	
			Near Bodega Bay, from Marin/Sonoma County line to 0.8 mile North of					
Sonoma	VAR110003	State-Managed	Bay Hill Rd., Rehabilitate Pavement (TC)	STP	STP-P001597	09/24/2015	\$2,740,600	
			Son Co, Near Cloverdale, at 2.4 mi West of North Cloverdale Blvd, Storm					
Sonoma	VAR110005	State-Managed	Damage Repair	ER	ER-47C4004	09/24/2015	\$1,426,191	
			State Route 121 Near the Community of Schellville at 0.6 Mile South of					
Sonoma	VAR110005	State-Managed	Napa Road, Repair Roadway Pavement Slipout (TC)	STP	STP-P121027	09/16/2015	\$1,433,700	
			On SR 128 near Cloverdale at Pm 1.8 West of Cloverdale Blvd, Install					
Sonoma	VAR110005	State-Managed	Segmented Pile Retaining Wall (TC)	STP	STP-P128054	09/22/2015	(\$231,173)	
							\$455,725,780	\$40,206,536
l	•		(Figures may not add up due to rounding) Magative numbers indicate a d			•		· · · ·

^{*} Total Obligation Amount, rounded to the nearest dollar. (Figures may not add up due to rounding.) Negative numbers indicate a deobligation, where the federal funding commitment is no longer needed for the project.

TABLE 2: FEDERAL TRANSIT ADMINISTRATION OBLIGATIONS, FFY 2014-15

County	TIP ID / EA	Operator	Project Name	Program	FTA Grant Number	FTA Grant Date	FTA Grant Amount*	Future Funding
Alameda	ALA090065	BART	BART: Fare Collection Equipment	5337 - FG	CA-54-0041	09/25/2015	\$5,726,499	
Alameda	ALA130033	Union City Transit	Union City Transit: Replacement of (2) Buses	5307 - Capital	CA-90-Z123-01	09/03/2015	\$588,728	
Regional	BRT030004	BART	BART Train Control Renovation	5337 - FG	CA-54-0041	09/25/2015	\$8,340,085	
Regional	BRT030005	BART	BART: Traction Power System Renovation	5337 - FG	CA-54-0041	09/25/2015	\$3,000,000	
Regional	BRT97100B	BART	BART: Rail, Way and Structures Program	5337 - FG	CA-54-0041	09/25/2015	\$13,147,345	
Regional	BRT99T01B	BART	ADA Paratransit Capital Accessibility Improve	5307 - TCP	CA-90-Z276	09/25/2015	\$2,255,679	
Contra Costa	CC-070092	Tri-Delta	ECCTA: Transit Bus Replacements	5339 - Bus	CA-34-0032	09/25/2015	\$375,050	
Contra Costa	CC-150001	WestCAT	WestCAT: Replacement of (10) Paratransit Cut-Aways	5307 - TCP	CA-90-Z286	09/21/2015	\$984,000	
Contra Costa	CC-150002	WestCAT	WestCAT: Purchase of (10) Radio systems	5307 - TCP	CA-90-286	09/21/2015	\$8,000	
Contra Costa	CC-150003	WestCAT	WestCAT: Purchase of (2) Electronic Fareboxes	5307 - TCP	CA-90-Z286	09/21/2015	\$28,498	
Contra Costa	CC-150004	WestCAT	WestCAT: Replace (1) 2003 40ft Revenue Vehicle	5307 - TCP	CA-90-Z286	09/21/2015	\$427,220	
Contra Costa	CC-150005	WestCAT	WestCAT: Replace (1) 40ft Rev. Vehicle with 45ft	5307 - TCP	CA-90-Z286	09/21/2015	\$497,740	
Contra Costa	CC-150006	CCTA	CCCTA: Replace 18 30' Buses	5339 - Bus	CA-34-0032	09/25/2015	\$710,302	
Marin	MRN150001	MCTD	MCTD: Replace 9 ADA Paratransit Vehicles	5307 - TCP	CA-90-Z190-01	05/12/2015	\$713,400	
Marin	MRN150002	MCTD	MCTD: Replace 3 Stagecoach Vehicles	5307 - TCP	CA-90-Z190-01	05/12/2015	\$364,080	
Marin	MRN150003	MCTD	MCTD: Fareboxes	5307 - TCP	CA-90-Z190-01	05/12/2015	\$47,462	
Regional	REG050020	BART	BART Car Exchange (Preventive Maintenance)	5337 - FG	CA-54-0041	09/25/2015	\$46,038,405	
Regional	REG050020	BART	BART Car Exchange (Preventive Maintenance)	5307 - TCP	CA-90-2276	09/25/2015	\$1,345,875	
Regional	REG090037	BART	BART: Railcar Procurement Program	5337 - FG	CA-54-0041	09/25/2015	\$438,450	
Regional	REG090051	Caltrain	Caltrain: Revenue Vehicle Rehab Program	5307 - TCP	CA-90-Z237	08/26/2015	\$109,650	
Regional	REG090055	WETA	WETA: Ferry Propulsion System Replacement	5337 - FG	CA-54-0044	09/01/2015	\$2,288,000	
Regional	REG090057	WETA	WETA: Ferry Major Component Rehab/Replacement	5337 - FG	CA-54-0044	09/01/2015	\$3,077,133	
Regional	REG150004	Various Agencies	GL: Lifeline Cycle 4 5307 JARC	5307 - Lifeline	CA-90-Z221	09/21/2015	\$38,182	
Regional	REG150004	Various Agencies	GL: Lifeline Cycle 4 5307 JARC	5307 - Lifeline	CA-90-Z239	09/24/2015	\$698,844	
Regional	REG150004	Various Agencies	GL: Lifeline Cycle 4 5307 JARC	5307 - Lifeline	CA-90-Z286	09/24/2015	\$87,387	
Regional	REG150004	Various Agencies	GL: Lifeline Cycle 4 5307 JARC	5307 - Lifeline	CA-90-Z287	09/24/2015	\$30,318	
Regional	REG150004	Various Agencies	GL: Lifeline Cycle 4 5307 JARC	5307 - Lifeline	CA-90-Z298	09/25/2015	\$418,135	
Santa Clara	SCL050001	VTA	VTA: Standard & Small Bus Replacement	5339 - Bus	CA-34-0032	09/25/2015	\$2,387,508	
Santa Clara	SCL110005	VTA	BART - Warm Springs to Berryessa Extension	5309 - NS	CA-03-0818-03	09/15/2015	\$150,000,000	
San Mateo	SF-010028	Caltrain	Caltrain Electrification	5337 - FG	CA-54-0034	08/18/2015	\$4,236,074	
San Francisco	SF-010037	SFMTA	SF Muni Third St LRT Phase 2 - New Central Subway	5309 - NS	CA-03-0767-08	09/24/2015	\$150,000,000	
San Francisco	SF-130020	SFMTA	SFMTA: Purchase 60 foot expansion motor coaches	5307 - TCP	CA-90-Z180-01	09/15/2015	\$30,500,000	
San Francisco	SF-150004	SFMTA	SFMTA Station-Area Ped and Bicycle Access Imp.	5307 - TCP	CA-90-Z239	09/24/2015	\$500,000	
San Francisco	SF-150005	SFMTA	SFMTA - Replacement of (67) 40' Motor Coaches	5339 - Bus	CA-34-0032	09/25/2015	\$5,725,808	
San Francisco	SF-150005	SFMTA	SFMTA - Replacement of (67) 40' Motor Coaches	5307 - TCP	CA-90-Z180-01	09/15/2015	\$5,000,000	
San Francisco	SF-150005	SFMTA	SFMTA - Replacement of (67) 40' Motor Coaches	5307 - TCP	CA-90-Z239	09/24/2015	\$5,591,261	
San Francisco	SF-150006	SFMTA	SFMTA Replacement of 98 60' Motor Coaches	5307 - TCP	CA-90-Z180-01	09/15/2015	\$8,365,234	
San Francisco	SF-150006	SFMTA	SFMTA Replacement of 98 60' Motor Coaches	5307 - TCP	CA-90-Z239	09/24/2015	\$20,000,000	
San Francisco	SF-150007	SFMTA	SFMTA Farebox Replacement	5307 - TCP	CA-90-Z180-01	09/15/2015	\$1,120,000	
San Francisco	SF-990022	SFMTA	SFMTA: ADA Paratransit operating support	5307 - TCP	CA-90-Z239	09/24/2015	\$3,990,682	
San Mateo	SM-010054	Caltrain	San Mateo Bridges Replacement	5337 - FG	CA-54-0034	08/18/2015	\$7,100,000	
Solano	SOL010006	Fairfield-Suisun Transit	Fairfield-Suisun Transit: Operating Assistance	5307 - TCP	CA-90-Z245	07/20/2015	\$1,673,592	
Solano	SOL010007	Vacaville	Vacaville Transit: Operating Assistance	5307 - TCP	CA-90-Z261	09/30/2015	\$985,000	

TABLE 2: FEDERAL TRANSIT ADMINISTRATION OBLIGATIONS, FFY 2014-15

County	TIP ID / EA	Operator	Project Name	Program	FTA Grant Number	FTA Grant Date	FTA Grant Amount*	Future Funding
Solano	SOL070032	SolTrans	SolTrans: Preventive Maintenance	5307 - TCP	CA-90-Z298	09/25/2015	\$300,000	
Solano	SOL090034	SolTrans	Bus Replacement (Alternative Fuel)	5307 - TCP	CA-90-Z298	09/25/2015	\$30,598	
Solano	SOL090034	SolTrans	Bus Replacement (Alternative Fuel)	5307 - TCP	CA-90-Z298	09/25/2015	\$416,385	
Solano	SOL110025	SolTrans	SolTrans: ADA Paratransit Operating Subsidy	5307 - TCP	CA-90-Z298	09/25/2015	\$302,177	
Solano	SOL110038	SolTrans	SolTrans: Technology Enhancements	5307 - TCP	CA-90-Z298	09/25/2015	\$75,000	
Solano	SOL110040	SolTrans	SolTrans: Operating Assistance	5307 - TCP	CA-90-Z298	09/25/2015	\$2,839,481	
Solano	SOL130019	SolTrans	Bus Replacement (Commuter)	5307 - TCP	CA-90-Z298	09/25/2015	\$975,000	
Sonoma	SON030005	Sonoma County Transit	Sonoma Co Transit :Preventive Maintenance Program	5307 - TCP	CA-90-Z287	09/10/2015	\$1,083,789	
Sonoma	SON050021	Sonoma County Transit	Sonoma County Transit: Bus Stop Improvement	5307 - TCP	CA-90-Z287	09/10/2015	\$14,703	
Sonoma	SON090030	Petaluma	Petaluma Transit: AVL System	5307 - TCP	CA-90-Z221	09/21/2015	\$352,302	
Sonoma	SON110049	Sonoma County Transit	Sonoma County Transit: Replacement Bus Purchase	5339 - Bus	CA-34-0032	09/25/2015	\$164,661	
Sonoma	SON110049	Sonoma County Transit	Sonoma County Transit: Replacement Bus Purchase	5307 - TCP	CA-90-Z287	09/10/2015	\$371,875	
Sonoma	SON110052	Petaluma	Petaluma: Replace 2 Paratransit Cutaways FY14	5307 - TCP	CA-90-Z221	09/21/2015	\$10,657	
Sonoma	SON150004	Petaluma	Petaluma Transit: Purchase (1) Fixed Route Bus	5307 - TCP	CA-90-Z221	09/21/2015	\$283,608	
Sonoma	SON150005	Petaluma	Petaluma Transit: (3) Digital Two-Way Radios	5307 - TCP	CA-90-Z221	09/21/2015	\$1,476	
Sonoma	SON150007	Petaluma	Petaluma Transit: ADA Set-Aside	5307 - TCP	CA-90-Z221	09/21/2015	\$82,795	
Sonoma	SON150008	Santa Rosa City Bus	SantaRosa Bus: Bus Replacement Purchase	5339 - Bus	CA-34-0032	09/25/2015	\$227,389	
					TOTAL		\$496,491,522	\$0

^{*} Total Obligation Amount, rounded to the nearest dollar. (Figures may not add up due to rounding.) Negative numbers indicate a deobligation, where the federal funding commitment is no longer needed for the project.